


Unified Planning Work Program for Fiscal Year 2022 and Fiscal Year 2023

PUERTO RICO METROPOLITAN PLANNING ORGANIZATION (MPO) FOR SAN JUAN, AGUADILLA, AND URBANIZED AREAS UNDER 200,000





"The preparation of this report was financed in part through a grant from the Federal Transit Administration (FTA), of the U.S. Department of Transportation, administered by the Puerto Rico Highway and Transportation Authority (PRHTA)."



Content

Executive Summary	1
Introduction	2
UPWP Development Process	6
Puerto Rico MPO Organization	10
Work Element 1: Administration	14
Work Element 2: Puerto Rico 2045 Long Range Transportation Plan Work	23
Element 3: Special Project Planning	26
Work Element 4: Data Collection	34

List of Figures

Figure 1: Structure and composition of the MPO

Figure 2: Urbanized Areas defined by the 2010 Census

Figure 3: Transportation Metropolitan Areas and Transportation Planning Region

List of Tables

Table 1: Index of the Work Elements

Table 2: The 2020 & 2021 FTA Apportionment/Carryover

Table 3: FTA Section 5304 and Local Match Funds

Table 4: Summary Table of Tasks and Funding in this UPWP Document: Section 5304

Table 5 FTA Section 5303 and Local Match Funds

Table 6. Summary Table of Tasks and Funding in this UPWP Document: Section 5303

Appendix

Appendix A. Ongoing Planning Activities

Appendix B. Puerto Rico State Planning and Research Program (PR-SPR)

Appendix C. Description of the Federal Required Planning Documents

EXECUTIVE SUMMARY

The Puerto Rico Unified Planning Work Program (UPWP) for Fiscal Year 2022 and Fiscal Year 2023 presents the planning activities with federal funds by the state, municipalities, and agencies for the San Juan Metropolitan Area, the Aguadilla Metropolitan Area and all Urbanized Areas Under 200,000 Population. This Unified Planning Work Program is a two-year transportation planning work program detailing transportation planning, programs, and activities to be performed by the Puerto Rico Metropolitan Planning Organization (PRMPO) for the period of October 1, 2021, to September 30, 2023.

The planning activities are usually defined in four work elements composed of recurring and non-recurring tasks. Thus, the planning funds are distributed in the following elements: 1-Program Administration and Planning Support Activities; 2-Long Range Transportation Plan, 3- Special Project Planning (transportation planning studies, non-recurring activities); 4- Data Collection.

The UPWP includes a description of the planning work and resulting products, who will perform the work, time frames for completing the work, the cost of the work, and the source(s) of funds.

The Puerto Rico Highway and Transportation Authority (PRHTA) is the designated recipient of the planning grant funds from Federal Highway Administration (FHWA) funds, also known as "PL" or planning funds, and Federal Transit Administration (FTA) Section 5305(d) funds. The PL Funds (FHWA) are programmed in the Puerto Rico State Planning and Research Program (PR-SPR). The planning tasks description and budget of the PR-SPR are currently approved for fiscal year 2021 for the San Juan and Aguadilla TMA's can be found in the State Planning & Research Program under tasks 614 and 615. A copy of these tasks can be found in Appendix E.

Finally, on December 2020, FHWA and FTA held a Transportation Management Area (TMA) Certification Review, under provision of 23 CFR 450.334 and 49 CFR 613.334, of the transportation planning process of the San Juan and Aguadilla TMA. A draft report of the certification review will be available by April 2021. The activities listed under the administration work element of this UPWP are focused in continued compliance with FTA requirements.

Introduction: UPWP 2022-2023

The Federal Transit Administration (FTA) C 8100.1D circular defines the Unified Planning Work Program (UPWP) as a: program of work identifying the planning priorities and activities to be carried out within a Metropolitan Planning Area. At a minimum, UPWP covers a 1-2-year period and includes: a description of the planning work and resulting products, the organization that will be responsible of performing the work, time frames for completing the work, the cost of the work, and the sources of funds (FTA C 8100.1D).

According to FTA C 8100.1D, a UPWP is focused on a single metropolitan area and is develop by the Metropolitan Planning Organization (MPO) within that area. But in Puerto Rico there is one UPWP that integrates the planning activities of the San Juan Urbanized Area, Aguadilla Urbanized Area and the Urbanized Areas Under 200,000.

Annually the MPO staff updates the UPWP as required by state and federal regulation. The UPWP is a task-b as e d budget outlining all major transportation planning activities to be undertaken by the members of the MPO. For each task the purpose, previous work accomplishments, project description and methodology, responsible person and agency, and the funding source(s) are identified. This UPWP grouped the task in four work elements:

Table 1. Index of Work Elements

1-Program Administration and Planning Support Activities	This includes tasks required to manage the transportation planning process on a continuing basis. Tasks included: UPWP development and Planning Program Administration (Section 5303/5304 funds for Metropolitan and Statewide Planning Program), Staff Support to the MPO, Development of the Transportation Improvement Program for the SJUZA, AUZA, and UZAs, and public involvement activities. This is a recurring planning activity.
2-Puerto Rico 2045 Long Rage Administration	Maintain a multimodal LRTP, financially feasible, consistent with the goals and keep track of the establish performance measures.
3- Special Project Planning	New transportation system planning studies. Non-recurring planning studies.
4- Data Collection	The basic data collection consists of reporting the data of the "Públicos" for the National Transit Data Base: 1-Públicos Data Collection (ridership, vehicle miles traveled, e.g.); 2-Safety and Security (Públicos incidents data collection).

Tasks in this UPWP are generally funded with Federal Transit Administration Funds, particularly from Section 5303 and 5304. All projects included in this UPWP that

have not yet disbursements, will be funded with Toll Credits to fulfill their local match.

Table 2. The 2020 and 2021 FTA Apportionments

	FY 2020	FY 2021
Section 5303	\$1,821,037.00	\$1,728,950.00
Section 5304	\$353,325.00	\$378,913.00
Total	\$2,174,362.00	\$2,107,863.00

Table 3. FTA Section 5304 and Local Match Funds

Section 5304	80% FTA	20% Local	100% Federal Match	
3ection 5504	\$374,220	TDC	\$374,220	

Table 4. Summary Table of Tasks and Funding in this UPWP Document: Section 5304

Task/ Sub-	Description		Two Year	rs Program	Total Estimated Cost	Remarks
tasks			2022	2023	Est. Cost	
1	Adm-UPWP and Grant	F	\$ 25,000.00	\$ 25,000.00	\$ 50,000.00	
	Administration	S				
		T	\$ 25,000.00	\$ 25,000.00	\$ 50,000.00	
1.1	Administration - 1.1 Staff Support to	F	\$ 20,000.00	\$ 20,000.00	\$ 40,000.00	
1.1	MPO Operation	S				
	'	T	\$ 20,000.00	\$ 20,000.00	\$ 40,000.00	
	Administration- TIP 1.2 Development and	F	\$ 20,000.00	\$ 20,000.00	\$ 40,000.00	
1.2		S				
	Maintenance	T	\$ 20,000.00	\$ 20,000.00	\$ 40,000.00	

	Administration- Public	F	\$ 40,000.00	-	\$ 40,000.00	
1.3	1.3 Involvement					
	Program	T	\$ 40,000.00	-	\$ 40,000.00	
	Administration-	F	\$ 22,000.00	\$ 22,220.00	\$ 44,220.00	
1.4	Professional	S				
	Development	T	\$ 22,000.00	\$ 22,220.00	\$ 44,220.00	
1.5	Administration- Title VI Civil Rights, Environmental Justice, EEO, and Disadvantage	F	\$ 20,000.00	\$ 20,000.00	\$ 40,000.00	
	Business Enterprise	S				
	Program	T	\$ 20,000.00	\$ 20,000.00	\$ 40,000.00	
1.6	Administration- Interagency Agreements and	F	\$ 10,000.00	\$ 10,000.00	\$ 20,000.00	
	Contract Legal	S				
	Revision	T	\$ 10,000.00	\$ 10,000.00	\$ 20,000.00	
	Long Range	F	\$ 100,000.00		\$ 100,000.00	
28-06	Transportation	S	*			
	Plan	Т	\$ 100,000.00		\$ 100,000.00	
	Total Federal		\$257,000.00	\$117,220.00	\$374,220.00	
	*Total State		0	0	0	
	Total		\$257,000.00	\$117,220.00	\$374,220.00	

Table 5 FTA Section 5303 and Local Match Funds

C F202	80% FTA	20% Local	100% Federal Match
Section 5303	\$1,157,000	TDC	\$1,157,000

Table 6. Summary Table of Tasks and Funding in this UPWP Document: Section 5303

		Two Years	s Program	Total Estimated Cost	
Description		2022	2023	Est. Cost	Remarks
Comprehensive	F	\$81,000.00		\$81,000.00	
Transportation Plan for the Municipality of	S	-			
Loíza	T	\$81,000.00		\$81,000.00	
Comprehensive	F	\$81,000.00		\$81,000.00	
Transportation Study for the Municipality of	S	-			
Quebradillas	T	\$81,000.00		\$81,000.00	
Evaluation of the	F	\$65,000.00		\$65,000.00	
current transit system for the Municipality of	S	-			
San Sebastian	T	\$65,000.00		\$65,000.00	
NTD "Publicos"	F	\$400,000.00	\$400,000.00	\$800,000.00	
Islandwide Data Collection.	S	\$0.00		\$0.00	
Collection.	T	\$400,000.00	\$400,000.00	\$800,000.00	
NTD "Publicos" Safety	F	\$65,000.00	\$65,000.00	\$130,000.00	
and Security Data Collection.	S	\$0.00		\$0.00	
Collection.	T	\$65,000.00	\$65,000.00	\$130,000.00	
Total Federal		\$692,000.00	\$465,000.00	\$1,157,000.00	
Total State		\$0.00			
Total		\$692,000.00	\$465,000.00	\$1,157,000.00	

UPWP Development Process

The Federal Coordination Office (FCO) of the Puerto Rico Highway and Transportation Authority (PRHTA), as part of the operational staff of the MPO, is responsible for the preparation of the UPWP, which is based on petitions for funds submitted by transit agencies, Municipalities within each of the urbanized areas and from the DTPW and the PRHTA. These petitions for non-recurring planning activities are analyzed by the FCO and discussed with the MPO Technical Committee members. Petitions are evaluated and selected according to: the purpose or justification (what is expected to obtain from the requested planning activity), the consistency with the Puerto Rico Long Range Transportation Plan, the cost estimation, and the availability of the local match funds.

Before final approval by the MPO, the FCO published a public notice to inform that the draft of the UPWP is available for review and comment. A 15-day response period is provided to submit comments. The notice also states that copies of the UPWP draft are available for review at the various municipalities and at the PRHTA central office. In addition, a letter is sent to the MPO members informing of the date of the MPO meeting, including a copy of the draft of the Transportation Improvement Program (TIP) and UPWP for their review and comments at the meeting.

Once the draft of the UPWP document is presented for consideration and endorsement of the MPO Policy Committee for the SJUA, AUA, and the Urbanized Areas Under (UZA) 200,000 Population, the PRHTA send the document for toFHWA and FTA for their review and approval. The final UPWP incorporates the suggestions and revisions from FTA.

UPWP Framework

Overview of the Transportation Planning Process: Continuous, cooperative, and comprehensive

The transportation planning is an essential part in the provision and implementation of the transportation system. Contrary to what some may think about planning, the transportation plan is not the transportation planning process. The transportation planning provides to the state, region or community with a vision for its future; it encompasses a comprehensive understanding of the pluralism necessities from different stakeholders as to engaged in a cooperative process to foster the involvement by all the users of the system; and is continuous, since it requires the monitoring and evaluation of the system's performance and condition.

The Federal regulation 23 USC 134-135 requires a statewide and metropolitan process. In general, the transportation planning process is described as a continuous, cooperative, and comprehensive process. Some of the steps involving the transportation planning process consist of:

- Monitoring existing conditions,
- Forecasting future population and employment growth, including assessing land uses in the region and identify major growth corridors,
- Identifying current and projected future transportation problems and needs, and analyzing, through detailed planning studies, various transportation improvement strategies to address those needs,
- Developing long-range plans and short-range programs of alternative capital improvement and operational strategies for moving people and goods,
- Estimating the impact of recommended future improvements to the transportation system on environmental features, including air quality
- Developing a financial plan for securing enough revenues to cover the costs of implanting strategies

Although there is no single agency or entity responsible for the entire transportation system, the transportation planning process is responsibility of the MPO.

The Metropolitan Planning Organization

A Metropolitan Planning Organization (MPO) is a transportation policy-making body made-up of representatives from local government and transportation agencies with authority and responsibility in metropolitan planning areas. This organization is designated to carry out the metropolitan area's transportation planning process (FTA C 8100.1D).

This organization was required in an early 1970's Federal legislation. The legislation required the formation of an MPO for any urbanized area (UZA) with population greater than 50,000 and was created in other to ensure that existing and future transportation expenditure followed the (3-C) planning process: comprehensive, continuing, and cooperative. All Federal funding for transportation projects and programs is channeled through the MPO.

According to FTA regulations, the MPO is responsible for:

- Responsible for establishing a fair and impartial setting for all regional decision-making in the metropolitan area
- Identify and evaluate alternative transportation improvement options: use data and planning methods to generate and evaluate alternatives.

The planning studies and evaluations are included in the UPWP.

- Prepare and maintain a Metropolitan Transportation Plan
- Develop a Transportation Improvement Program (TIP)
- Involve the public

However, the MPO must coordinate with the state Department of Transportation (DOT), and produce the following documents:

- The Metropolitan Long-R ange Transportation Plan (LRTP), means the official multimodal transportation plan addressing no less than 20 years planning horizon, but is updated a least every 4 or 5 years by the MPO through the transportation planning process.
- The Transportation Improvement Program (TIP) means a prioritized listing/ program of transportation projects covering a period of three or four years that is develop and formally adopted by an MPO as part of the metropolitan planning process, consistent with the LRTP, and required for projects to be eligible for funding.
- Unified Planning Work Program (UPWP) means a statement of work identifying the planning priorities and activities to be carried out within a metropolitan planning area.
- The state DOT must develop the Long-range Statewide Transportation Plan and the Statewide Transportation Improvement Program (STIP).
- The Long-range Statewide Transportation Plan is a policy-oriented document or may include a list of specific projects (it will be discussed on another section).
- The STIP is a statewide prioritized listing/ program of transportation projects covering a period of four years that is consistent with the Long-range Statewide Transportation Plan, metropolitan transportation plan and TIP's, and required for projects to be eligible for funding.

Planning Emphasis Areas

The passage of the federal legislation Fixing America's Surface Transportation Act (FAST-act) continues the growing focus from MAP-21 to require MPOs that serve TMAs to:

- Have transit agency officials in their governing structures and
- MPOs are required to establish performance targets that address national performance measures issued by the U.S. DOT and are based on goals outlined in law-safety, infrastructure condition, congestion reduction, system reliability, economic vitality, environmental sustainability, reduced project delivery delays, transit safety, and transit asset management.

In that addition, FAST Act brought about a renewed focus on transportation planning, that resulted in the issued of three Planning Emphasize Areas that must be included in the UPWP and SPR work programs. These PEA's are:

- MAP-21 Implementation Performance Based Planning- as mention above, the MPOs and States hasto establish and use a performancebased approach to transportation decision making, therefore a selection of the performance targets needs to be developed.
- Regional Cooperation- the purpose is to improve the coordination and cooperation through a multi-jurisdictional planning concept. MPOs are encouraging to create cross boundaries partnerships, share data and resources, create alliances, round table forums, promote regional alternatives solutions to transportation problems.
- Ladders of Opportunity- enhance opportunities for all Americans by investing in transportation projects as to better connect communities to employment, educational, health and commercial centers, as well as stimulate long-term job growth.

The development and implementations of the planning activities herein program includes the support of these PEA's.

<u>Planning Factors</u>

In the development of this UPWP, the MPO considered the planning factors as updated in FAST-Act:

- 1. Support the economic vitality of the metropolitan area, especially by enabling global competitiveness, productivity, And efficiency;
- 2. Increase the safety of the transportation system for motorized and non-motorized users;
- Increase the security of the transportation system for motorized and nonmotorized users;
- Increase the accessibility and mobility of people and for freight;
- Protect and enhance the environment, promote energy conservation, improve the quality of life, and promote consistency between transportation improvements and State and local planned growth and economic development patterns;
- 6. Enhance the integration and connectivity of the transportation system, across and between modes, for people and freight;
- 7. Promote efficient system management and operation; and
- 8. Emphasize the preservation of the existing transportation system.
- 9. Improve the resiliency and reliability of the transportation system.
- 10. Enhance travel and tourist

Task Title	Planning Factors									
lask little	1	2	3	4	5	6	7	8	9	10
Comprehensive Transportation Plan for the Municipality of Loiza										
Comprehensive Transportation Study for the Municipality of Quebradillas										
Evaluation of the current transit system for the Municipality of San Sebastian										
NTD "Públicos" Safety and Security Data Collection										
NTD "Públicos" Data Collection for All Urbanized Areas and Islandwide										
2045 LRTP										
Program Administration and Planning Support Activities: UPWP Development & Grant Support, TIP Development & Maintenance, Public Involvement Program, Professional Development, Title VI and Legal Revision										

PUERTO RICO MPO ORGANIZATION

In January 12, 1973, and as authorized by Plan Number 6 for the Reorganization of the Executive Branch of the Commonwealth of Puerto Rico, the Department of Public Works was reorganized and renamed the Department of Transportation and Public Works (DTPW), becoming the central government agency responsible for transportation programs for the Commonwealth of Puerto Rico. As part of this Reorganization Plan, the Highway Authority (latter on Highway and Transportation Authority), the Ports Authority (PA) and the Metropolitan Bus Authority (MBA) were ascribed to the DTPW. In 1989, the PA became separate entity. In that same year, the Governor of the Puerto Rico designated the DTPW as the statewide agency responsible for carrying out the provisions of 23 USC 134 and with the requirements of Chapter 53, 49 USC 1602, 1603, and 1604. Therefore, the Secretary of the DTPW is the President of the Metropolitan Planning Organization (MPO) for all urbanized areas of Puerto Rico.

The DTPW is responsible for the planning, development, coordination, and administration of all transportation activities. The Agency formulates the general policy for surface, air, and water transportation for the Commonwealth of Puerto Rico and recommends programs, projects, and other measures which will meet the Island's needs regarding transportation services and facilities to be adopted by the Governor and/or the Legislative Assembly. Soundly formulated public policy promotes the development of an integrated, efficient, and safe transportation system that will expedite the development of the economy and improve the general welfare and safety of citizens. The DTWP/PRHTA continually evaluates and studies transportation problems.

The authorities attached to the DTPW operate as public corporations, which provide them with fiscal autonomy and administrative flexibility. Their functions are formulated under policies adopted by the Secretary of DTPW.

On March 6, 1991, the Governor signed Law Number 1, which changed the name of the Highway Authority to the Puerto Rico Highway and Transportation Authority (HTA) and widened its responsibilities to include planning, promotion, and development of the transit system. Within the San Juan Urbanized Area (SJUZA), the HTA is also empowered to contract the operation of public transportation services. Law Number 1 of 1991 also contemplated the development of a Statewide (Islandwide) Transportation Plan, which presents the public policies and strategies related to transportation and serves as a guide for public and private activities.

Puerto Rico MPO composition

In Puerto Rico, there is one MPO, although according to the 2000 and 2010 Census of Population, there are two urbanized area with population over 200,000- also known as Transportation Management Area (TMA)- San Juan and Aguadilla urbanized areas, and nine consolidated urbanized areas with population of 50,000 to 199,999 (under 200,000 population). Although it is well known that the 2010 Census revealed that Puerto Rico suffer a decrease in population, this didn't have a substantial effect in the UZA's boundaries.

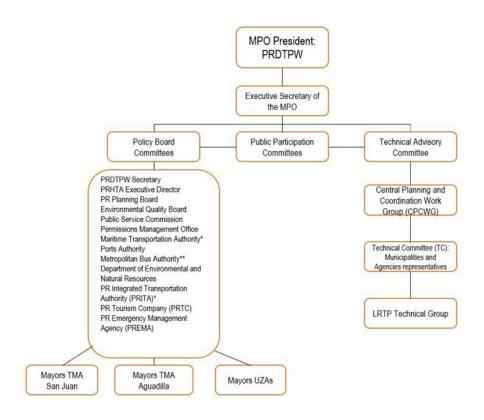


Figure 1: Structure and composition of the MPO

Meanwhile, Puerto Rico MPO's is organized in three Policy Committees (one committee for each Urbanized Area) and a Technical Committees in order to promote an urban transportation planning process that responds to the Commonwealth necessities as well as to the goals and objectives of local communities, and to assure a forum for cooperative decision-making in the planning process. The three Policy Committees are: the committee for the San Juan Urbanized Areas (SJUZA), the committee for the Aguadilla Urbanized Areas (AUZA), and the committee for the Urbanized Areas Under 200,000 Population

(UZA's).

The committee for the San Juan Urbanized Area (SJUZA), is defined by the 2000 Census as falling in the funding category of areas with over one million inhabitants and comprising the following thirty- eight (38) municipalities:

1. Aguas Buenas	2. Aibonito	3. Barranquitas	4. Bayamón
5. Caguas	6. Canóvanas	7. Carolina	8. Cataño
9. Cayey	10. Ciales	11. Cidra	12. Coamo*
13. Comerío	14. Corozal	15. Dorado	16. Guaynabo
17. Gurabo	18. Humacao	19. Juncos	20. Las Piedras
21. Loíza	22. Manatí	23. Maunabo	24. Morovis
25. Naguabo	26. Naranjito	27. Orocovis	28. Patillas
29. Río Grande	30. Salinas	31. San Juan	32. San Lorenzo
33. Toa Alta	34. Toa Baja	35. Trujillo Alto	36. Vega Alta
37. Vega Baja	38. Yabucoa		

The committee for the Aguadilla Urbanized Area of (AUZA), which falls in the funding category of areas with over 200,000 and less than one million inhabitants, is defined as comprising the following eleven (11) municipalities:

1. Aguada	2. Aguadilla	3. Añasco	4. Camuy
5. Isabela	6. Lares	7. Las Marías	8. Moca
9. San Sebastían	10. Rincón	11. Utuado	

The committee for Urbanized Areas Under 200,000 Population (UZA), which integrates twenty-eight municipalities, is defined as follows:

Urbanized Area (50,000- 199,999)	Comprising municipalities
➤ Arecibo	Arecibo**, Camuy, Hatillo, and Quebradillas Ceiba,
➤ Fajardo	Fajardo, Luquillo, and Naguabo
➤ Florida- Imbéry- Barceloneta	Florida, Barceloneta, Arecibo**, Manatí
➤ Guayama	Arroyo, Guayama, Patillas, and Salinas
➤ Juana Díaz	Juana Díaz, and Villalba
➤ Mayagüez	Añasco, Hormigueros, and Mayagüez
➤ Ponce	Ponce

➤ San Germán	Cabo Rojo, Lajas, Sabana Grande, and San
➤ Yauco	Germán Guánica, Guayanilla, Peñuelas, and Yauco

^{**}Arecibo is indeed in two Urbanized Areas: in Arecibo Urbanized Area and in Florida-Imbéry-Barceloneta Urbanized Area.

The Policy Committees are the cooperative decision-making among local officials (Mayors), state agencies related to transportation, and representatives of various Federal agencies and the public. Members include the following voting and non-voting representatives:

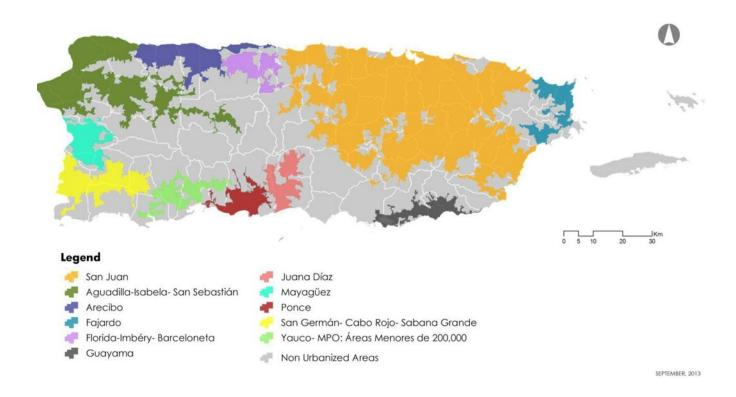
Voting

- 1. Secretary of Department of Transportation and Public Works
- Executive Director of the Puerto Rico Highway and Transportation Authority (PRHTA)
- Executive Director of Ports Authority (PA)
- 4. President and General Manager of the Metropolitan Bus Authority (MBA)
- 5. President, Planning Board (PB)
- 6. President, Public Service Commission (PSC)
- 7. President, Environmental Quality Board (EQB)
- 8. Maritime Transportation Authority (MTA)
- 9. Executive Director, Puerto Rico Integrated Transportation Authority
- 10. PR Tourism Company
- 11.PR Emergency Management Agency
- 12. The 72 mayors of the municipalities included in the urbanized areas (SJUA 38; AUA 11; UZA 23)

Non-Votina

- 1. Puerto Rico Division Administrator, Region I, FHWA
- 2. Regional Administrator, Region IV, FTA





Work Element 1: Program Administration and Planning Support Activities

Preparation of UPWP, Grant Management, MPO operation and public involvement activities, interagency coordination

Petitioner: PRHTA

Task: 2000

Title: UPWP Development & Grant Administration of the Metropolitan Transportation Planning Program and Statewide Transportation Planning Program

PURPOSE:

- To conduct the transportation planning process for the PRMPO and its member jurisdictions and partners in a manner that complies with federal and state requirements.
- Prepare, manage and monitor the development of the UPWP tasks

PREVIOUS WORK:

- Puerto Rico UPWP 2020-2021, as amended.
- Grant execution: PR-2019-018-00 and PR-2020-004-00.
- Preparation of Interagency Agreements
- The administration of the overall planning process, which includes all correspondence, meetings, status updates on all state and federal reports e.g. LRTP, STIP, TMA Certifications, among others is being completed on a daily basis with all participant offices,
- Purchase Orders, Employee Time Distribution Sheets are other example documents that were worked on.

METHODOLOGY/ SCOPE OF WORK:

- Ensure projects are properly funded and begin and end dates are within grant agreement timeframe.
- Review and update the UPWP to address any changes.
- Document distribution to all the MPO members.
- Seek approval from the members of the three MPO Policy Committees.
- Administer the work to be performed: overlook of the task to be done, provide technical assistance to the subrecipients (municipalities and agencies) of Metropolitan Planning Program (MPP) funds. This also includes an evaluation of the Municipalities and Agencies petitions for MPP funds, scope of work assessment, listing the recommended and not recommended MPP petitions for planning activities, incorporating the new tasks in the UPWP.
- Prepare the budget and distribution of the MPP funds for the 2018 Assignments and the identification of available MPP funds from other older Grants.
- Develop and process the third-party agreements between the PRHTA and the subrecipients of MPP.

- Prepare work scope(s) and budgets for planning grants and process grant application.
- Process grants amendments and budget revision.
- Grant Close Out preparation. Project Completion Report to close out grants, as appropriate.
- Request progress report to the subrecipients of MPP funds. Submit the quarterly progress report of the MPP open grants.
- Process reimbursement request from MPP subrecipients. Manage a check list to verify the reimbursement request comply with the necessary documentation to process it to the Accounting Office of PRHTA.
- Reproduce the UPWP and publish the availability of the document for the people to comment.
- Maintain financial records, invoices, quarterly progress reports and annual audits
- Complete the PRMPO certification process pursuant to federal and state regulations
- Review existing agreements and modify/update as needed
- Monitor and maintain a two-year Unified Planning Work Program for FY 22-FY23, including any necessary revisions, and provide at least quarterly progress reports and reimbursement requests
- Coordinate UPWP tasks with participating agencies or municipalities.
- Prepare the draft FY2022- FY2023 UPWP in 2021.

PRODUCTS & SCHEDULE:

- Quarterly Progress Reports
- Minutes and reports required for the transportation planning process ongoing
- Single Audit Report Request annually
- Certification and Assurances annually
- Interagency Agreements- as needed
- Update PBMPO Interlocal Agreement as needed
- Update standard MPO agreements as needed
- UPWP monitoring, maintenance/revisions, and expenditure Reports/Reimbursements - quarterly/as needed
- UPWP revisions and updates- as needed

COORDINATED BY:

Federal Coordination Office and Fiscal Section, Accounting Office

Sub-task 1.1 Petitioner: PRHTA

Title: Staff Support to the MPO Operation

PURPOSE:

- Administrate and reinforce the planning responsibilities of the PRMPO
- TMA certification review implementation and monitoring of corrective actions
- Develop strategies to improve PRMPO operations, project management, performance measures definition and implementation

METHODOLOGY/ SCOPE OF WORK:

- Designation of the Technical Advisory Committee.
- Organized the meetings with the Policy Committee and the Technical Committee for each Urbanized Area: San Juan UZA, Aguadilla UZA and UZA Under 200,000 Population.
- Prepare agenda packages and minutes in support of PRMPO board and committee meetings.
- The MPO staff prepares agendas, updates the informational material, prepare the PowerPoint presentation, process the letter of invitation to the MPO members and publish the public notice to announcing the dates of the meetings.
- Evaluate the necessity of developing a strategic plan for the PRMPO.
- Prepare, certify and process MPO Resolutions.
- Prepare summary minutes and distribute the recording of the MPO Policy Committee meetings.
- Update the MPO membership contact information.
- Provide technical assistance to the municipalities and agencies on FTA and FHWA programs.
- Maintain the MPO members informed on issues related to transportation, funding, grant management and programmed projects.
- Coordinate activities with participating transportation partners.
- The MPO staff prepares agendas, updates the informational material, prepare the PowerPoint presentation, process the letter of invitation to the MPO members and publish the public notice to announcing the dates of the meetings.

FND PRODUCTS:

- Power point presentations, brochures, copies of the STIP, TIP and UPWP
- MPO agendas
- Recordings of the MPO Policy Committee meetings
- MPO members directory

 MPO Administrative and Operational Regulation WORK SCHEDULE:

These are annual recurring activities.

COORDINATED BY:

• Federal Coordination Office

Sub-task 1.2 Petitioner: PRHTA

Title: TIP Development and Maintenance

Create, maintain, review and update a program of transportation system capital projects and operations support for a 4-Year period for each Urbanized Area (San Juan, Aguadilla and Under 200,000) consistent with the long-range planning activities and in compliance with all federal and state statutory requirements.

PREVIOUS WORK:

- TIP 2019-2022 for San Juan Urbanized Area, approved on March 19, 2019.
- TIP 2019-2022 for Aguadilla Urbanized Area, approved on March 19, 2019.
- TIP 2019-2022 for Urbanized Areas Under 200,000 Habitants, March 19 2019.

METHODOLOGY/ SCOPE OF WORK:

- The PRHTA staff in collaboration with each urbanized area Technical Committee will reviewed and submit to the three Policy Committee of each Urbanized Area (San Juan, Aguadilla, and the UZA's) the list of projects and transportation expending that will be included in the TIP.
- Describe and prioritize the surface transportation programs and projects that receive federal funds, for every transportation mode, to be implemented during the program period.
- Review scope of projects, priorities and schedule. This work is usually carried out between the months of January and June.
- Maintain ongoing activities to monitor and report on progress and status of programmed projects.
- Prepare document for MPO Committees, and Board review and approval.
- Seek endorsement of TIP document by all MPO Committees, including the MPO Policy Committee.
- Refine the Prioritization Process to consider the results of the LRTP, and performance measures developed.
- Coordinate the public participation meetings for compliance with FAST-

- ACT, in developing the TIP and STIP.
- Publish the interactive TIP on the PBMPO website for use by the public and other agencies
- Prepare an annual list of projects for which Federal funds (FTA) were obligated for inclusion in the TIP
- Solicit and evaluate applications for the Transportation Alternatives
 Program and any competitive funding made available from Surface
 Transportation Program (SU) Funds

END PRODUCTS:

- TIP 2019-2022 for San Juan Urbanized Area (Amendment #2)
- TIP 2018-2021 for Aguadilla Urbanized Area (Amendment #2)
- TIP 2018-2021 for Urbanized Areas Under 200,000 (Amendment #2)

WORK SCHEDULE:

- Start Date: the tasks usually begin in January (call for projects) and continues with the approval of the TIPs
- TIP amendments as needed
- Annual Listing of Projects for Federal funds obligated in the preceding year.

COORDINATED BY:

Federal Coordination Office

Sub-task 1.3 Petitioner: PRHTA

Title: Public Involvement Program

PURPOSE:

- Ensure citizen and community input (gather ideas, voice their concerns and needs) in all aspects of the multimodal transportation planning and decision-making process before plans and programs are approved
- Develop a proactive and ongoing public participation process that includes the public, stakeholders, and other governmental bodies at the island, regional, and local levels.
- Publicize the project to increase public awareness about transportation issues and publicize the role of DTPW/PRHTA in the plan development.
- Create communications channels with the public and others to encourage public participation and input.

PREVIOUS WORK:

- MPO public participations meetings to inform on FTA and FHWA funds availability and the federal and local transportation dispositions.
- Coordinate with the PRHTA Civil Right Office the revision of the PRMPO documents and collect data
- Meetings with public transit users and elderly and handicapped organizations
- Regional meetings between DTPW officials, municipal technical staff and elected officials
- Introduction meeting of the MPO and transportation planning process to new elected officials
- Create an email address to receive public comments.
- Creating a contact base with email address list, and including the
 municipalities, committee members, service, trade, and other
 organizations, including professional groups such as the area's American
 Planning Association, Institute of Transportation Engineers, and American
 Institute of Architects.

METHODOLOGY/ SCOPE OF WORK:

- Evaluation of measures of the PIP effectiveness
- Update the Public Involvement Plan (PIP) and the PRMPO Rules.
- Coordinate regional meetings with municipalities to establish a dialogue about their transit systems and explore opportunities to develop a regional transit system.
- Posting a flyer announcing the MPO meetings on the PRHTA website.
- Maintaining and conducting meetings with the Citizen Advisory and Economic Development Committees. The membership in these groups was identified jointly by the MPO and PRHTA to provide a broad cross-section of representation of transportation stakeholder interests across user groups, freight interests, affected and benefited partners, modal interests, transportation disadvantaged groups, and others. These candidates were appointed by the Executive Secretary of the Puerto Rico MPO. Their work began after the model development in early 2012 and continues through the project completion.
- Making presentations to the MPO Policy Board committee. The MPO staff prepares agendas, updates the informational material, prepare the power point presentation, process the letter of invitation to the MPO members and publish the public notice to announcing the dates of the meetings.
- Posting the approved UPWP, TIP's and STIP on the PRHTA website (under Federal Coordination Office).
- Developing bilingual press releases, public service announcements, and notices for distribution through the PRHTA Communications and Press Office to media outlets.
- Informed the public about the availability of the planning documents drafts

(LRTP, UPWP, TIP, and STIP) for their revision and to provide the opportunity to comment.

END PRODUCTS:

- Updated Public Involvement Plan (PIP) and revision of the PRMPO Rules
- Creation of Public Advisory Committee and Designation of the Technical Advisory Committee
- MPO Collaboration Agreement to state and determine the MPO, State, public transportation operator's roles and responsibilities.
- Website redesign, maintenance and updates ongoing
- Facebook page maintenance and updates ongoing

COORDINATED BY:

PRHTA: Federal Coordination Office, Strategic Planning Office & Special Studies and Programming Office

Sub-task 1.4

Petitioner: PRHTA

Title: Professional Development

PURPOSE:

 Transportation planning funds will be used for staff members of the MPO to attend transportation planning and professional development conferences, workshops, and training.

PREVIOUS WORK:

- Triennial Review Workshops
- FTA/ FHWA webinars

METHODOLOGY/ SCOPE OF WORK:

- The MPO will organize training sessions for the Transportation Policy Board and subcommittee members and to local governments and participating agencies.
- A list of themes or areas of knowledge are going to be develop, in order to prepare a training program
- Request NTI seminars
- Provide training for PRMPO staff and PRMPO Board members

END PRODUCTS AND SCHEDULE

- Training program with the necessities and work plan
- Seminars- annually

COORDINATED BY:

PRHTA: Federal Coordination Office, Strategic Planning Office & Special Studies and Programming Office

Sub-task 1.5 Petitioner: PRHTA

Title: Title VI Civil Rights, Environmental Justice, EEO, and Disadvantage Business Enterprise Program

PURPOSE:

- Maintain an analytical approach that produces procedures that meet Title VI and Environmental Justice requirements by ensuring that federallyfunded transportation projects adequately consider effects on lowincome and minority segments of the population.
- Set policies for Disparate Impact and Disproportionate Burden as now required by Title VI.
- Update Title VI related documents, policies and procedures, as required.

PREVIOUS WORK:

- DBE goal methodology
- Title IV assurances, nondiscrimination policy and complaint filing procedure
- Limited English Proficiency Plan Update.

METHODOLOGY/ SCOPE OF WORK:

- Attend PRMPO meetings,
- Review the PRMPO documents as to address the Civil Rights requirements
- Collect statistical data on those, disadvantage communities, impacted by the program, services and activities
- Coordinate with the Puerto Rico 2045 Long Range Transportation Plan Team in order assess the demographic and socioeconomic information
- Execution on DBE goal methodology: revision of the federal clauses and Request for Proposal procurement
- Certify companies as DBE and update the DBE directory

END PRODUCTS

ADA Transition Plan 2019

COORDINATED BY:

PRHTA: Civil Rights Office

Sub-task 1.6

Petitioner: PRHTA

Title: Interagency Agreements and Contract Legal Revision

PURPOSE:

Prepare and/or review all contracts, interagency agreements, reports, and federal transportation related documentation

PREVIOUS WORK:

Review interagency agreements between PRHTA and PRMPO members

METHODOLOGY/ SCOPE OF WORK:

- Attend PRMPO meetings,
- Federal clauses revisions
- Master Agreement incorporation
- Development of the PRHTA Annual Certification and Assurances
- Procurement Assessment
- Third Party Contract Development

END PRODUCTS AND SCHEDULE

Interagency agreement- as needed

Coordinated Office

• PRHTA: Federal Coordination Office and Legal Advisor Office

Work Element 2: Puerto Rico 2045 Long Range Transportation Plan (LRTP)

TASK 2-1

Puerto Rico 2045 Long Range Transportation Plan Execution and Maintenance

PURPOSE:

- The Federal Regulations (CFR 23 Part 450) requires updating the Metropolitan Transportation Plan or Regional Long Range Transportation Plan, every five years, in air attainment areas, and since the Puerto Rico 2045 Multimodal and Sustainable Long-Range Transportation Plan and the other seven Regional LRTP were approved on 2018.
- This task will provide maintenance and execution of the approved plan.

PREVIOUS WORK:

- 2040 Islandwide Long Range Transportation Plan
- 2040 San Juan Metropolitan LRTP
- 2040 Aguadilla Metropolitan LRTP
- 2040 Regional LRTPs: for the North, Southwest, South, Southeast and East

METHODOLOGY/ SCOPE OF WORK:

- Evaluation of the progress and status of programmed project.
- Revision of the financial financing mechanisms and possible new options to generate revenues for need
- capital investments and transportation operations, as per applicable federal regulation.
- Maintain ongoing activities to monitor and report on progress and status of programmed projects.
- Prepare document for MPO Committees, and Board review and approval.
- Seek endorsement of TIP document by all MPO Committees, including the MPO Policy Committee.
- Coordinate with FHWA, FTA, PRHTA and other stakeholders in the development and implementation of
- performance-based planning and programming to comply with FAST-ACT.
- Evaluate access to essential services to identify transportation connectivity gaps, including traditionally
- underserved populations.
- Monitor the adopted LRTP for changes due to socio-economic changes and requests for modifications from
- the municipalities.
- Review the data and plan annually to determine if amendments are needed.
- Coordinate the LRTP with the PRHTA traffic performance standards (TPS) system to monitor impacts from

- proposed development.
- Retain a consultant to assist in modeling and evaluating the LRTP and any amendments against FAST Act
- performance measures.
- Update data and information needed to validate the travel demand model.
- Identify possible new projects, and revised the projects of the illustrative list that could advance policy
- goals, including preparing adequate cost estimates as per new federal regulations.
- Utilization of travel models and others planning tools to evaluate potential projects and programs.
- Air quality conformity determination assessment.

END PRODUCTS & WORK SCHEDULE:

Monitoring, maintaining and supporting the adopted LRTP -ongoing

COORDINATED BY:

PRHTA= Strategic Planning Office

Task/ Sub-	I Description I		Two Years Program		Total Estimated Cost
			2022	2023	Est. Cost
28-06	Long Range Transportation Plan	F	\$ 100,000.00		\$ 100,000.00
		S	\$ -	-	\$ -
		T	\$ 100,000.00		\$ 100,000.00

Work Element 3: Special Project Planning New Transportation Planning Tasks for: San Juan, Aguadilla, and Urbanized Areas Under 200,000 San Juan Urbanized Area Task 3-1

Municipality of Loíza

Comprehensive Transportation Plan for the Municipality of Loíza

PURPOSE OF THE ACTIVITY:

The Municipality of Loíza is requesting funds to complete a comprehensive study of the public transportation system that attends the mobility needs of the population of Loíza at a local and regional level. This study will help the Municipality to improve the mobility needs; identifying patterns, common destinations, and typical travel times for residents. The creation of a transportation system in our town will benefit a population with 52% of people of low or low moderate income.

PREVIOUS WORK:

Memorial del Plan de Usos de Terrenos Municipal de Loíza (2016)

METHODOLOGY/SCOPE OF WORK

- Define vision, goals, objective and performance for the transit system
- Develop a document that identifies transportation strategies and projects for the Municipality of Loíza based on input received from the community and field studies.
- Demographic study of the resident population: Identify travel patterns,
 Evaluate existing conditions
- Detailed transportation evaluation that meets the specific needs of the Municipality of Loíza by making operational improvements, increasing network connectivity and preserving the current investment in transportation infrastructure.
- Identify transportation system improvements that will support a sustainable multimodal travel network.
- Include community consensus on future transportation needs required to support anticipated growth and development
- Supporting community vision and goals by integrating land use and transportation.
- Develop a set of scenarios for the transit system and selection of best and preferred transit alternative.

FND PRODUCTS

- Comprehensive Transportation Plan
- Capital plan and Financial plan

SCHEDULE:

Start Date: October 2021; End Date: October 2022

COORDINATED BY:

Paul P. Fuentes Rivera, Federal Programs Official, Municipality of Loíza

COST AND FUNDING SOURCE:

Description		Two Years Prog	ıram	Total Estimated Cost	Remarks
		2022	2023	Est. Cost	
Comprehensive	F	\$81,000.00		\$81,000.00	
Transportation Plan for	S	-			
the Municipality of Loiza	T	\$81,000.00		\$81,000.00	

Urbanized Areas Under 200,000 Population

Municipality of Quebradillas

Comprehensive Transportation Plan for the Municipality of Quebradillas

PURPOSE OF THE ACTIVITY:

The study will serve as a tool for the development of the transportation system. The goal is to boost the access and mobility of citizens and visitors in urban and tourist areas in Quebradillas. This will result in significant improvement of quality of life and economic development for our municipality and its residents and visitors. Study will allow the improvement of the transit system to enhance the accessibility to the citizens, especially seniors, individuals with disabilities to the commercial areas, urban areas, services areas and government offices within the municipality.

PREVIOUS WORK:

- Plan de Ordenación Territorial
- Plan Multimodal a Largo Plazo al 2045

METHODOLOGY/SCOPE OF WORK

- Preparation of the procurement process: RFP development, public notice publication, award, contract for professional services.
- Background and Plan Purpose
- Review of applicable Municipal and State planning documents, in order to assess the current land use and transportation framework.
- Provide an assessment of demographic trends and projections, with special emphasis on elderly population and population with disabilities.
- Provide an overview of economic and development trends and projections.
- Assess the transportation system, including road, transit, pedestrian and cyclist infrastructure.
- Include surveys for transit users and possible transit users, pedestrian, cyclists and car users.
- Develop a vision, goals and objectives, for the transportation system.
- Develop a set of scenarios for the transit system and selection of best and preferred transit alternative.
- Planning context and trends: Socioeconomic characteristics, income characteristics, housing stock and workforce characteristics.
- Municipal and Regional transportation systems: Major activity centers, surveys, evaluation of road infrastructure, needs and deficiencies, evaluation of proposed networks.

END PRODUCTS

- Transit system for the municipality
- Corridor routes profiles schedules, type of vehicles
- Capital Improvements
- Paratransit Plan
- Maps of Transit and paratransit routes
- Recommendations, a completed socioeconomic study, routes profilesschedule, analysis of the types of transit vehicles (size, passenger capacity, fuel efficiency, maps of transit and paratransit routes.)

SCHEDULE:

Start Date: October 2021; End Date: October 2022

COORDINATED BY:

Ing. Edgar Sein, Secretario Operacional y Desarrollo de Proyectos, Municipality of Quebradillas

COST AND FUNDING SOURCE:

Description		Two Years Prog	ıram	Total Estimated Cost	Remarks	
		2022	2023	Est. Cost		
Comprehensive	F	\$81,000.00		\$81,000.00		
Transportation Study for the Municipality of	S	-				
Quebradillas	T	\$81,000.00		\$81,000.00		

Aguadilla Urbanized Area

Municipality of San Sebastian

Evaluation of the current transit system for the Municipality of San Sebastian

PURPOSE OF THE ACTIVITY:

The Municipality of San Sebastian a study should be carried out that allows us check if existing stops require location changes given factors such as are: the mobility needs of the population, changes in the location of agencies governments that respond to the pressing needs of citizens, risk factors on the roads to the trolley make their stops for collection of passengers, feasibility of building sheds at stops, recommendations of construction of sheds and many other factors.

PREVIOUS WORK:

Plan de Ordenamiento Territorial (1998)

METHODOLOGY/SCOPE OF WORK

- The evaluation will provide recommendations for mass transportation need and government planning, tendencies in the municipality's urban growth and will study the need for improvement to the existing transportation system.
- The evaluation will evaluate the tendencies in the municipality urban traffic growth, particularly the entrance and exit point. A diagnostic of road condition, sidewalks and signage will be considered, too.
- Interview Key Users: The identified key users will be interview from the following areas: commuters, government officials, urban center businesses owners, "públicos" drivers, and tourist, others as necessary.
- The assessment will evaluate the current and future operation transportation system. Also, current vehicular traffic in the urban area, routes, public transportation and infrastructure.
- The assessment will target persons with disabilities who are unable to access Fixed Route services, evaluation of area with handicap commuter where services don't get there. It must also include the criteria that could be used to serve the mentioned population and provides recommendations on how to integrate the service to this population.
- Operational Cost: The assessment will consider different source of funding.
 At the moment, the primary source will be FTA funding. It will also,
 considerate possible service fares. It will also assess the route efficiency,
 required vehicle per routes to maximize the efficiency of the system,

- maintenance expenses, financial impact of capital expenditures, etc.
- Recommendation: Those recommendations must include guidance to maximize the operations, new environmental technology to integrate in the system, integration of private services, and routes hours. Most of the recommendations should be implemented.

END PRODUCTS:

SCHEDULE:

Start Date: October 2021; End Date: October 2022

COORDINATED BY:

Maritza Ruiz Esteves, Directora, Fondos Federales, Municipality of San Sebastian

COST AND FUNDING SOURCE:

Description		Two Years Prog		Total Estimated Cost	Remarks
		2022	2023	Est. Cost	
Evaluation of the	F	\$65,000.00		\$65,000.00	
current transit system	S	-			
for the Municipality of San Sebastian	T	\$65,000.00		\$65,000.00	

Work element 4: Data Collection

Petitioner: PRHTA

NTD "Públicos" Data Collection for San Juan, Aguadilla and all of Puerto Rico Urbanized Areas

PURPOSE OF THE ACTIVITY

- Gather, analyze and summarize data on "público" service in Puerto Rico's TMAs, small UZAs and Non- UZAs. The data is used to estimate performance statistics which will be submitted to the NTD Reporting System.
- To calculate/estimate "público" service performance statistics for all Puerto Rico's UZA's. These statistics are related to the NTD Reporting System.
- To assist the DTPW/HTA in the preparation of the annual report of the "público" service for the NTD.
- To use a statistically valid sampling method –in compliance with FTA C2710.1A– in the gathering and estimation of passenger activities in the "público" system for all TMAs, UZAs and Non-UZAs.
- To coordinate with the DTPW/PRHTA staff and municipal officers from all municipalities of Puerto Rico to facilitate the collection of data and information related to the project.

PREVIOUS WORK:

NTD annual reports, June 2019-July2020

METHODOLOGY/ SCOPE OF WORK:

- Initial Project Coordination
- Review and Implementation of Methodology
- Preparation to Conduct Field Surveys
- The training program administered to the field supervisors and field
- surveyors
- Design of Screenline Survey
- Design of Checkride Survey
- Execution of Screenline Survey and Checkride Survey
- Calculation of Público Service Statistics
- Calculation of NTD Público Service Statistics
- Collecting and Analyzing Data on Público Terminals
- Calculation of Deadhead, Layover and Loading Factors
- Meetings, Reports and Data Delivery

END PRODUCTS:

- Progress Reports
- Monthly Reports
- Final Report

WORK SCHEDULE: This is a recurring activity.

COORDINATED BY:

• PRHTA: Federal Coordination Office and Strategic Planning Office

COST AND FUNDING SOURCE:

Description		Two Years	s Program	Total Estimated Cost	Remarks
		2022	2023	Est. Cost	
NTD "Publicas"	F	\$400,000.00	\$400,000.00	\$800,000.00	
NTD "Publicos" Islandwide Data	S				
Collection.	T	\$400,000.00	\$400,000.00	\$800,000.00	

Petitioner: PRHTA

NTD Safety and Security Data Collection for San Juan, Aguadilla and all of Puerto Rico Urbanized Areas

PURPOSE OF THE ACTIVITY

- To obtain a monthly report of accidents and incidents in the "público" transportation system as for San Juan Metropolitan Area, Aguadilla Urbanized Area, all Puerto Rico's small urbanized areas and six (6) rural municipalities required by FTA's current regulations. This is a project managed by the PRHTA, but the Authority contracted a firm to collect the required data.
- The consultant firm will follow FTA requirements and all applicable Federal rules and regulations and will establish coordination with any third parties that gather, manage and/or control input data needed for FTA reporting purposes.
- Database system on Accidents and Incidents will be also web-enabled for remote read only access by DTPW/PRHTA officials for which technical coordination will be conducted with DTPW/PRHTA's staff. Additionally, to assist the DTPW/PRHTA to develop and submit on time the Safety and Security Reports.

PREVIOUS WORK:

Annual NTD Report 2019-2020

METHODOLOGY/ SCOPE OF WORK:

- Initial Project Coordination
- Assessment of Project Requirements
- Methodology for Data Collection
- Development/Enhancement of Database Reporting System
- Data Collection: for major and non-major incidents on públicos in all designated areas.
- Delivery Reports

END PRODUCTS:

- Progress Report
- Monthly Reports
- Final Report: A summary of all incidents will be presented according to the Safety Monthly Summary Incident Reporting form used by the NTD.
- The S&S-50 form, S&S-40 form and required information will be utilized as quideline.
- The Safety Monthly Summary Report form will capture monthly summary information on fires and other less severe safety incidents that are not

reported on the Major Incident Report. For each mode and type of service operated, one report will be completed every month. The report will be submitted in printed and digital format (PDF).

WORK SCHEDULE:

This is an ongoing task.

COORDINATED BY:

PRHTA: Federal Coordination & Office and Strategic Planning Office

COST AND FUNDING SOURCE

Description		Two Years	s Program	Total Estimated Cost	Remarks
		2022	2023	Est. Cost	
NTD "Publicas" Safaty	F	\$65,000.00	\$65,000.00	\$130,000.00	
NTD "Publicos" Safety and Security Data	S	\$0.00		\$0.00	
Collection.	T	\$65,000.00	\$65,000.00	\$130,000.00	

Appendix A
ONGOING PLANNING ACTIVITIES:
Activities financed with Federal planning
assistance awarded in previous fiscal years as
carryover

	ONGOING PLANNING ACTIVITIES								
									Status (as of March 2021)
Petitioner	Total	80%	20%	MPO	Planning Activity	Grant	Tas k	UPWP	
Cayey	\$100,000	\$80,000	\$20,000	SJUZA	Study of the Public Transportation Network and Viability of an Exclusive Route for the Public Transit System in the Urban Area of Cayey	PR-80-0006- 01		2012-13	Municipality submitted petition to reopen the task.
Ponce	\$133,550	\$106,840	\$26,710	UZA	Completion of the Feasibility Study, NEPA compliance and the Preliminary Design for the SITRAS Maintenance Facility and Yard, for the Municipality of Ponce	PR-80-0006- 01			Municipality is requesting additional funding for the completion of the project
Arroyo	\$52,000	\$41,600	\$10,400	UZA	Stategic Transit Plan	PR-80-0007		2014- 2015	Final draft was submitted for evaluation
Carolina	\$80,000	\$64,000	\$16,000	SJUZA	Study for Establishing a Transit Corridor Between Isla Verde, the International Airport, and the Carolina's Traditional Downtown	PR-80-0007	13- 02	2013-14	Municipality submitted petition to reopen the task.
Cidra	\$48,000	\$38,400	\$9,600	SJUZA	Implementation of the Transit System Plan	PR-80-0007	13- 03	2013-14	Municipality submitted petition to reopen the task.
Coamo	\$60,000	\$48,000	\$12,000	SJUZA	Short Range Transit Plan for the Municipality of Coamo	PR-80-0007	13- 04	2013-14	Final invoice was submitted. Task will be closed.
Florida	\$45,000	\$36,000	\$9,000	UZA	Short Range Transit Plan for the Municipality of Florida	PR-80-0007	13- 06	2013-14	Final draft is under revision
Guayama	\$58,000	\$46,400	\$11,600	UZA	Short Range Transit Plan for the Municipality of Guayama	PR-80-0007	13- 07	2013-14	RFP process is underway
Guayanilla	\$60,000	\$48,000	\$12,000	UZA	Short Range Transit Plan for the Municipality of Guayanilla	PR-80-0007	13- 08	2013-14	Closed- funds will be reprogram
Lajas	\$60,000	48,000	12000	UZA	Strategic Transit Plan for the Municipality of Lajas	PR-80-0007	13- 9	2013-14	Last invoice was submitted. Task will be closed.
Luquillo	\$57,000	\$45,600	11400	UZA	Strategic Transit Plan for the Municipality of Luquillo	PR-80-0007	13- 10	2013-14	Study is underway
Patillas	\$55,000	\$44,000	\$11,000	UZA	Short Range Transit Plan for the Municipality of Patillas	PR-80-0007	13- 13	2013-14	Closed- funds will be reprogram
Rincon	\$62,000	\$49,600	\$12,400	AUZA	Strategic Transportation Plan	PR-80-0007	13- 14	2013-14	Time extension was requested
Rio Grande	\$60,000	\$48,000	\$12,000	UZA	Multimodal Transportation Plan	PR-80-0007	13- 15	2013-14	Obligated
Salinas	\$60,000	\$48,000	\$12,000	UZA	Strategic Transit Plan for the Municipality of Salinas	PR-80-0007	13- 16	2013-14	RFP process is underway
Vega Baja	\$60,000	\$48,000	\$12,000	SJUZA	Strategic Transit Plan	PR-80-0007	13- 18	2013-14	Final report was submitted.
Santa Isabel	\$50,000	\$40,000	\$10,000	Rural	Short Range Transit Plan for Santa Isabel	PR-80-0007	13- 1 <i>7</i>	2013-14	Municipality requested a new agreement.

Naguabo	\$48,000	\$38,400	\$9,600	SJUZA	Implementation of the Transit System Plan for the Municipality of Naguabo	PR-80-0007	13- 11	2013-14	Final draft was submitted. Task to be closed.
Barceloneta	\$2,500,000	\$2,000,000	\$500,000	UZA	Feasibility Study for a Mass Transportation System Between Arecibo and Bayamón				Under FTA consideration
Barceloneta	\$60,000	\$48,000	\$12,000		Comprehens ive & Feasibility Study	PR-2016-004	15- 01		RFP process
Bayamón	\$225,000	\$180,000	\$45,000	SJUZA	Strategic Multimodal Transportation Plan	PR-2016-004	15- 02	2015	Study was completed
Caguas	\$375,000	\$300,000	\$75,000	SJUZA	Planning and Design of Two Bikes Routes	PR-2016-004	15- 03	2015	
Corozal	\$50,000	\$40,000	\$10,000	SJUZA	Transportatio n Improvement Plan	PR-2016-004	15- 04	2015	Study is underway
Vega Alta	\$48,000	\$38,400	\$9,600	SJUZA	Strategic Plan for Future Transit Services	PR-2016-004	15- 05	2015	RFP process
Aibonito	\$380,000	\$95,000	\$475,000	SJUZA	Feasibility Study for a Regional Transit Service Program for the Central Mountain Region	PR-2016-004	15- 07	2015	Study is underway
PRITA	\$500,000	\$125,000	\$625,000	SJUZA	Regional Transit Plan	PR-2016-004	15- 06	2015	
Cataño	\$40,800	\$40,800	Toll Credits	SJUZA	Strategic Multimodal Transportation Plan	PR-2019-002	3-1	2018- 2019	Interagency Agreement underway
Toa Alta	\$43,040	\$43,040	Toll Credits	SJUZA	Toa Alta's Transit Service Development Plan	PR-2019-002	3-2	2018- 2019	RFP process is underway
Canovanas	\$120,000	\$120,000	Toll Credits	SJUZA	Evaluation of the current transit system	PR-2019-002	3-3	2018- 2019	RFP process is underway
Vega Baja	\$144,000	\$144,000	Toll Credits	SJUZA	Feasibility study for the implementation of a Complete Streets Policy	PR-2019-002	3-4	2018- 2019	RFP process is underway
Моса	\$48,000.00	\$48,000.00	Toll Credits	AUA	Moca Transit Feasibility Study	PR-2019-002	3-5	2018- 2019	RFP process is underway
San	·	·	Toll	AUA	Feasibility study for the rehabilitation or new construction of the			2018-	Final invoice was submitted. Task will be
Sebastian	\$21,200.00	\$21,200.00	Credits Toll		publicos terminal	PR-2019-002	3-6	2019 2018-	closed.
Juana Diaz	\$64,000.00	\$64,000.00	Credits	UZA	Sustainable Transportation Plan	PR-2019-002	3-7	2019	RFP process is underway
			Toll					2018-	
Vieques	\$80,000.00	\$80,000.00	Credits Toll	Rural	Comprehensive Transportation Study	PR-2019-002	3-8	2019 2018-	RFP process is underway
Guanica	\$56,000.00	\$56,000.00	Credits	UZA	Elaboration and implementation of a public transiy system	PR-2019-002	3-9	2010-	Interagency Agreement underway
Villalba	\$80,000.00	\$80,000.00	Toll	UZA	Comprehensive Transit Study	PR-2019-002	3-	2018-	Interagency Agreement underway
	_		Credits				10	2019	
PRHTA	\$1,000,000. 00	\$1,000,000. 00	Toll Credits	Islandwi de	ADA Transition Plan	PR-2019-002	3-	2018- 2019	RFP process is underway
PRHTA	\$974,814.0	\$974,814.0	Toll	Islandwi	Short Range Planning Activities	PR-2019-002	3-	2019	
	0	0	Credits	de	3.15.1 KG.190 1 ISI III 19 / KG.111103	1.1. 2017 002	12	2019	
PRHTA	\$1,500,000.	\$1,500,000.	Toll	Islandwi	Transit Asset Management Plan	PR-2019-002	3-	2018-	Task was completed.
	00	00	Credits	de			13	2019	Indoor on one of A own a constant was also as
Humacao	\$64,000.00	\$64,000.00	Toll Credits	San Juan	Evaluation of the Public Transportation System for the Municipality of Humacao	PR-2019-018- 01-00		2020- 2021	Interagency Agreement underway

Vega Baja			Toll Credits	San Juan	Development of an evacuation plan in response/recovery to	PR-2019-018-	2020- 2021	Interagency Agreement underway
	\$32,000.00	\$32,000.00			emergencies/natural disasters for the Municipality of Vega Baja	01-00	2021	
Morovis			Toll	San Juan		DD 0010 010	2020-	First invoice was submitted.
	\$60,800.00	00 000 00	Credits		Congestion Study for the Adunicing lity of Adorovis	PR-2019-018-	2021	
Las Marias	φου,ουυ.υυ	\$60,800.00	Toll	Aguadill	Congestion Study for the Municipality of Morovis	01-00		Interagency Agreement underway
Las Marias			Credits	a		PR-2019-018-	2020-	interagency Agreement oriderway
	\$61,280.00	\$61,280.00	Croding	, a	Comprehensive Transit Study for the Municipality of Las Marias	01-00	2020	
Yauco	φοτ/200.00	φοτ,200.00	Toll	UZA	Comprehensive manship dreaty for the Morniespanity of East Manas	01 00	2021	Interagency Agreement underway
			Credits			PR-2019-018-	2020-	
	\$64,000	\$64,000			Evaluation of the Transit System of the Municipality of Yauco	01-00	2021	
Hatillo		·	Toll	UZA				Interagency Agreement underway
			Credits		Strategic Plan for the Transportation Program of the Municipality of	PR-2019-018-	2020-	
	\$48,000	\$48,000			Hatillo	01-00	2021	
PRHTA			Toll	Islandwi				Task is underway.
			Credits	de		PR-2019-018-	2020-	
	1,000,000	1,000,001	- "		Public Transportation Agency Safety Plan (PTSAP)	01-00	2021	
Aguas	4	* •••	Toll	San Juan	Feasibility study for the transit system for the Municipality of Aguas	PR-2020-004-	2020-	Interagency Agreement underway
Buenas	\$55,000	\$55,000	Credits	4 1:11	Buenas	00	2021	
Lares	# 70 000	¢70.000	Toll	Aguadill		PR-2020-004-	2020-	Interagency Agreement underway
Cala a Daia	\$70,000	\$70,000	Credits	G	Evaluation of the transportation system of the Municipality of Lares	00	2021	Lada an ara ara Anna ara araban araban arab
Cabo Rojo.	¢00,000	¢00,000	Toll Credits	UZA	Comprehensive Transportation Study for the Municipality of Cabo	PR-2020-004-	2020-	Interagency Agreement underway
Carra ay carra ara	\$80,000	\$80,000	Toll	Coup liveus	Rojo.	00	2021	latara a a a a A ara a aa a at a dan a
Canovanas			Credits	San Juan		DD 0000 004	2000	Interagency Agreement underway
	\$110,000	\$110,000	Credits		Feasibility Analysis for the Implementation of Complete Streets	PR-2020-004- 00	2020- 2021	
Yabucoa	\$110,000	\$110,000	Toll	San Juan	Policy in the Municipality of Canovanas			Interagency Agreement underway
Tabacaa	\$80,000	\$80,000	Credits	Jan Joan	Planning for Pedestrian and Bycicle Plan for the Municipality of Yabucoa	PR-2020-004- 00	2020- 2021	interagency Agreement oriderway
ATM	φου,υυυ	\$60,000	Toll		Tabacaa	00	2021	Interagency Agreement underway
7 (174)			Credits		Study for the establishment of transit routes for the users of the	PR-2020-004-	2020-	imoragency Agreement oriaciway
	\$300,000	\$300,000	Ol o allo		Maritime System- Island Service	00	2020	
Toa Baja	φοοσ,σοσ	φοσο,σσσ	Toll	San Juan	Comprehensive Transportation Plan for the Municipality of Toa	PR-2020-004-	2020-	Interagency Agreement underway
	\$130,000	\$130,000	Credits		Baja	00	2021	andragency rigides men and armay
Universidad	φισσίσσο	ψ100/000	Toll	UZA	- Saja		2021	Interagency Agreement underway
Interamerica			Credits		San German Campus Transportation Services Hub Viability and	PR-2020-004-	2020-	, , , , , , , , , , , , , , , , , , , ,
na	\$100,000	\$100,000			Development Study	00	2021	
Universidad	, ,		Toll	San Juan	'			Interagency Agreement underway
Sagrado			Credits		Feasibility for a Multimodal Transit System for Universidad Sagrado	PR-2020-004-	2020-	, ,
Corazon	\$100,000	\$100,000			Corazon	00	2021	
Tren Urbano			Toll	San Juan	Revitalization Plan (Transit Oriented Development) for the ATI-TU	PR-2020-004-	2020-	Interagency Agreement underway
	\$450,000	\$450,000	Credits		rail stations	00	2021	

Appendix B State Planning and Research (SPR) Program

URBAN TRANSPORTATION PLANNING - INTRODUCTION AND SUMMARY OF FUNDS

a. SAN JUAN TRANSPORTATION MANAGEMENT AREA (SJ-TMA) - TASK 614

Responsible Office(s): Area of Programming and Special Studies: Strategic

Planning Office

Contact: Axel Bierd Rivera, Int. Director (787) 721-8787 ext. 3604

BACKGROUND AND CONTEXT:

The Strategic Planning Office is under the Programming and Special Studies Area, as part of the infrastructure directorate. The **Strategic Planning Office (SPO)** conducts studies and generates multimodal transportation planning activities and products, with the support of other Offices, as discussed in the following sections.

In order to maintain transportation planning as a continuous, cooperative, and comprehensive valid and relevant process in the Metropolitan Areas of Puerto Rico, the Strategic Planning Office manages, coordinates and elaborates required or special transportation studies for urbanized areas, develops multimodal regional, statewide and special plans; and conducts several transportations related technical and citizen's participation activities. In addition, it evaluates public and private projects and plans and, through the site-permitting process, helps protect installed capacity and ROW needed for planned improvements. The SPO also advises the Secretary, the PRHTA Executive Director and other officials on diverse policy and planning issues, and generates and distributes planning information.

Following applicable public policies and federal and state regulations, these transportation planning activities emphasize on early consideration of environmental issues, stakeholders' involvement, public participation per the Fixing America's Surface Transportation Act (FAST-Act) of December, 2015 and most recent approved regulation (23 CFR Parts 450 and 771, and 49 CFR Part 613 of May, 2016).

There are eleven (11) Urbanized Areas for Puerto Rico, according to 2010 Census. The configuration of the San Juan and Aguadilla UZAs prevail as over 200,000 inhabitants' category, and are therefore considered "Transportation Management Areas" or **TMA**s until further noticed by federal regulations. Puerto Rico does not foresee significant changes in this regard.

Figure 1 shows the Transportation Planning Regions (TPRs) comprised by San Juan and Aguadilla TMAs, and remaining UZA regions. These TPRs in most cases define geographical areas that may include more than one urbanized areas as per Census definition, including non-urbanized municipalities, so that they conform to more logical planning units as established in 23CFR Part 450.

Figure 1. Transportation Planning Regions (TPRs)





OBJECTIVE

The main objective is to strengthen the capacities of the SPO, the Agency, and the MPO developing studies addressed to update transportation plans, and which can also enhance the operation of the facilities in the transportation system, both roads as public transport and non-motorized modes that pursue a context of livable and sustainable cities and places to ensure and improve mobility and access to the population through participatory processes.

In general, this TASK aims toward ensuring that: (1) transportation plans remain responsive to land use plans, policies and strategies, and the protection of the natural environment and historic heritage; (2) the transportation plan remains continuously consistent with current socio-economic growth and traveling patterns, and changes occurring in the study area; (3) priority allocation of existing and future funds remains consistent with socio-economic needs and development policies; (4) traffic trends information is available for further studies and design purposes; (5) the adopted Plan will contribute to the quality life improvement, and finally; (6) provisions are taken for the recommended implementation of a Congestion Management Process (CMP), as well as measures pertaining to Transportation System Management (TSM), Incident Management (IM) and Demand Management Measures (DMM). All of this is to be advanced while ensuring consistency with the transportation plans of adjacent metropolitan areas, and provisions of the Island wide Plan.

The following are specific objectives addressing these issues for this fiscal year:

- Complete metropolitan transportation plan for San Juan TMA in the long term as provided in federal regulation (23 CFR Part 450, and 49 CFR part 613 of May, 2016).
- Continue with the process of public involvement through stakeholder's committees and workshops for the development of the 2045 LRTP.
- To establish a database management system for congestion management reporting and transportation plans update process.
- Improve in-house research capacity through Cube transportation model software by attending software training and developing research agenda according to LRTP goals and objectives.

ACCOMPLISHMENTS DURING 2019-2020

During this period, the SPO will complete a Spanish version of the 2045 Long Range Transportation Plan to comply with federal regulations. The structure of the 2045 LRTP webpage will continue as a tool to keep MPO Policy Committee and citizens informed of the activities.

SPO is emphasizing in performance-based system defining a congestion management monitoring and reporting and the performance-based framework. The congestion management process, regarding highway performance, will report according to goals and performance measures established, and expanding its scope to incorporate reliability integrating methodological procedures published by the Strategic Highway Research Program (SHRP2). During this fiscal year will be structuring and defining this emphasis. Funding for the ITC project specified in Task 601 will also by provided by this task.

PROPOSED WORK FOR 2020-2021

SPO will developed a new RFP document.

Key Activities	Key Milestones	End Product	Estimated Completion Date
2045 Long Range Metropolitan Plan	Complete Spanish version	2045 LRTP in Spanish	completed
Congestion Management	Data collection	Database for congestion management	Completed
	Data Analysis	Report	September 30, 2021

Programmed Amount for FY 2019-2020	\$400,000.00
Expended Amount as of May 2020	\$7,396.00
Estimated Cost for 2020-2021	\$12,500.00
Carry Forward SPR-57	\$37,500.00
TASK 614 Total for 2020-2021	\$50,000.00

AGUADILLA TRANSPORTATION MANAGEMENT AREA (A-TMA) - TASK 615

Responsible Office(s):Area of Programming and Special Studies: Strategic Planning Office

Contact: Axel Bierd Rivera, INT. Director (787) 721-8787 ext. 3604

BACKGROUND AND CONTEXT:

The Strategic Planning Office is under the Programming and Special Studies Area, as part of the infrastructure directorate. The *Strategic Planning Office (SPO)* conducts studies and generates multimodal transportation planning activities and products, with the support of other Offices, as discussed in the following sections.

In order to maintain transportation planning as a continuous, cooperative, and comprehensive valid and relevant process in the Metropolitan Areas of Puerto Rico, the Strategic Planning Office manages, coordinates and elaborates required or special transportation studies for urbanized areas, develops multimodal regional, statewide and special plans; and conducts several transportations related technical and citizen's participation activities. In addition, it evaluates public and private projects and plans and, through the site-permitting process, helps protect installed capacity and ROW needed for planned improvements. The SPO also advises the Secretary, the PRHTA Executive Director and other officials on diverse policy and planning issues, and generates and distributes planning information.

Following applicable public policies and federal and state regulations, all of these transportation planning activities emphasize on early consideration of environmental issues, stakeholders' involvement, public participation according to the Fixing America's Surface Transportation Act (FAST-Act) of December, 2015 and most recent approved regulation (23 CFR Parts 450 and 771, and 49 CFR Part 613 of May, 2016).

There are eleven (11) Urbanized Areas for Puerto Rico, according to 2010 Census. The configuration of the San Juan and Aguadilla UZAs prevail as over 200,000 inhabitants' category, and are therefore considered "Transportation Management Areas" or **TMA**s until further noticed by federal regulations. Puerto Rico does not foresee significant changes in this regard.

Figure 1 shows the Transportation Planning Regions (TPRs) comprised by San Juan and Aguadilla TMAs, and remaining UZA regions. These TPRs in most cases define geographical areas that may include more than one urbanized areas as per Census definition, including non-urbanized municipalities, so that they conform to more logical planning units as established in 23CFR Part 450.

Figure 1. Transportation Planning Regions (TPRs)





OBJECTIVE

The main objective is to strengthen the capacities of the SPO, the Agency, and the MPO developing studies addressed to update transportation plans, and which can also enhance the operation of the facilities in the transportation system, both roads as public transport and non-motorized modes that pursue a context of livable and sustainable cities and places to ensure and improve mobility and access to the population through participatory processes.

In general, this TASK aims toward ensuring that: (1) transportation plans remain responsive to land use plans, policies and strategies, and the protection of the natural environment and historic heritage; (2) the transportation plan remains continuously consistent with current socio-economic growth and traveling patterns, and changes occurring in the study area; (3) priority allocation of existing and future funds remains consistent with socio-economic needs and development policies; (4) traffic trends information is available for further studies and design purposes; (5) the adopted Plan will contribute to the quality life improvement, and finally; (6) provisions are taken for the recommended implementation of a Congestion Management Process (CMP), as well as measures pertaining to Transportation System Management (TSM), Incident Management (IM) and Demand Management Measures (DMM). All of this is to be advanced while ensuring consistency with the transportation plans of adjacent metropolitan areas, and provisions of the Island wide Plan.

The following are specific objectives addressing these issues for this fiscal year:

- Complete metropolitan transportation plan for Aguadilla TMA in the long term as provided in federal regulation (23 CFR Part 450, and 49 CFR part 613 of May 2016).
- Continue with the process of public involvement through stakeholder's committees and workshops for the development of the 2045 LRTP.
- To establish a database management system for congestion management reporting and transportation plans update process.
- Improve in-house research capacity through Cube transportation model software by attending software training and developing research agenda according to LRTP goals and objectives.

ACCOMPLISHMENTS DURING 2019-2020

SPO completed the Spanish version of the 2045 Long Range Transportation Plan during this period to complying with federal regulations. The structure of the 2045 LRTP webpage will continue as a tool to keep MPO Policy Committee and citizens informed of the activities.

SPO is emphasized in performance-based system defining a congestion management monitoring and reporting and the performance-based framework. The congestion management process, regarding highway performance, will report according to goals and performance measures established, and expanding its scope to incorporate reliability integrating methodological procedures published by the Strategic Highway Research Program (SHRP2). During this fiscal year will be structuring and defining this emphasis.

PROPOSED WORK FOR 2020-2021

SPO will developed a new RFP document. Funding for the ITC project specified in Task 601 will also by provided by this task.

Key Activities	Key Milestones	End Product	Estimated Completion
			Date
2045 Long Range	Complete	2045 LRTP in	completed
Metropolitan Plan	Spanish	Spanish	
	version		
Congestion		Database for	Completed
Management	Data collection	congestion	
		management	
	Data Analysis	Report	September 30, 2021

Programmed Amount for FY 2019-2020	\$15,000.00
Expended Amount as of May 2020	\$9,099.00
Estimated Cost for 2020-2021	\$12,500.00
Carry Forward SPR-57	\$37,500.00
TASK 615 Total for 2020-2021	\$50,000.00

REGIONAL TRANSPORTATION PLANNING FOR URBANIZED AND RURAL AREAS (RURAL AND UZAS LESS THAN 200,000 INHABITANTS) - TASK 622

Responsible Office(s):Area Of Programming And Special Studies: Strategic Planning Office

Contact: Axel Bierd Rivera, INT. Director (787) 721-8787 ext. 3604

BACKGROUND AND CONTEXT:

The Strategic Planning Office is under the Programming and Special Studies Area, as part of the infrastructure directorate. The **Strategic Planning Office (SPO)** conducts studies and generates multimodal transportation planning activities and products, with the support of other Offices, as discussed in the following sections.

In order to maintain regional transportation planning as a continuous, cooperative, and comprehensive valid and relevant process in the rural and urbanized areas of Puerto Rico, the Strategic Planning Office manages, coordinates and elaborates required or special transportation studies for urbanized areas, develops multimodal regional, statewide and special plans; and conducts several transportation related technical and citizen's participation activities. In addition, it evaluates public and private projects and plans and, through the site-permitting process, helps protect installed capacity and ROW needed for planned improvements. The SPO also advises the Secretary, the PRHTA Executive Director and other officials on diverse policy and planning issues, and generates and distributes planning information.

Following applicable public policies and federal and state regulations, all of these transportation planning activities emphasize on early consideration of environmental issues, stakeholders' involvement, public participation according to the Fixing America's Surface Transportation Act (FAST-Act) of December, 2015 and most recent approved regulation (23 CFR Parts 450 and 771, and 49 CFR Part 613 of May, 2016).

There are eleven (11) Urbanized Areas for Puerto Rico, according to 2010 Census. The configuration of the San Juan and Aguadilla UZAs prevail as over 200,000 inhabitants' category, and are therefore considered "Transportation Management Areas" or **TMA**s until further noticed by federal regulations. Puerto Rico does not foresee significant changes in this regard.

Figure 1 shows the Transportation Planning Regions (TPRs) comprised by San Juan and Aguadilla TMAs, and remaining UZA regions. These TPRs in most cases define geographical areas that may include more than one urbanized areas as per Census definition, including non-urbanized municipalities, so that they conform to more logical planning units as established in 23CFR Part 450.

Figure 1. Transportation Planning Regions (TPRs)





OBJECTIVE

The main objective is to strengthen the capacities of the SPO, the Agency, and the MPO developing studies addressed to update transportation plans, and which can also enhance the operation of the facilities in the transportation system, both roads as public transport and non-motorized modes that pursue a context of livable and sustainable cities and places to ensure and improve mobility and access to the population through participatory processes.

In general, this TASK aims toward ensuring that: (1) transportation plans remain responsive to land use plans, policies and strategies, and the protection of the natural environment and historic heritage; (2) the transportation plan remains continuously consistent with current socio-economic growth and traveling patterns, and changes occurring in the study area; (3) priority allocation of existing and future funds remains consistent with socio-economic needs and development policies; (4) traffic trends information is available for further studies and design purposes; (5) the adopted Plan will contribute to the quality life improvement, and finally; (6) provisions are taken for the recommended implementation of a Congestion Management Process (CMP), as well as measures pertaining to Transportation System Management (TSM), Incident Management (IM) and Demand Management Measures (DMM). All of this is to be advanced while ensuring consistency with the transportation plans of adjacent metropolitan areas, and provisions of the Island wide Plan.

The following are specific objectives addressing these issues for this fiscal year:

- Complete metropolitan transportation plans (San Juan and Aguadilla) in the long term as provided in federal regulation (23 CFR Part 450, and 49 CFR part 613 of May 2016).
- Continue with the process of public involvement through stakeholder's committees and workshops for the development of the 2045 LRTP.
- Establish a database management system for congestion management reporting and transportation plans update process.
- Improve in-house research capacity through Cube transportation model software by attending software training and developing research agenda according to LRTP goals and objectives.

ACCOMPLISHMENTS DURING 2019-2020

SPO completed the Spanish Version of the 2045 Long Range Transportation Plan during this period to complying with federal regulations. The structure of the 2045 LRTP webpage will continue as a tool to keep MPO Policy Committee and citizens informed of the activities.

SPO emphasized in performance-based system defining a congestion management monitoring and reporting and the performance-based framework. The congestion management process, regarding highway performance, will report according to goals and performance measures established, and expanding its scope to incorporate reliability integrating methodological procedures published by the Strategic Highway Research Program (SHRP2). During this fiscal year will be structuring and defining this emphasis.

PROPOSED WORK FOR 2020-2021

SPO will developed a new RFP document. Funding for the ITC project specified in Task 601 will also by provided by this task.

Key Activities	Key Milestones	End Product	Estimated Completion Date
2045 Long Range	Complete	2045 LRTP in	completed
Metropolitan Plan	Spanish version	Spanish	
Congestion Management Data collection		Database for congestion management	Completed
	Data Analysis	Report	September 30, 2021

Programmed Amount for FY 2019-2020	\$200,000.00
Expended Amount as of May 2020	\$5,750.00
Estimated Cost for 2020-2021	\$12,500.00
Carry Forward SPR-57	\$37,500.00
TASK 622 Total for 2020-2021	\$50,000.00

Appendix C Description of the Federal Required Planning Documents

APENDIX C

DESCRIPTION OF THE FEDERAL REQUIRED PLANNING DOCUMENTS

Document	Who Develops	Who Approves	Time Horizon	Content	Update Requirements
UPWP	MPO- (PRHTA)	MPO & FTA	1-2 years	Planning Studies and Tasks	Annually- every federal fiscal year
Metropolitan Long Range State Transportation Plan	MPO- (PRHTA)	MPO	20 years	Future goals, strategies , and transportation projects at the metropolitan and regional level	Every 4- years
TIP	MPO- (PRHTA)	MPO/ Governor	4 years	Transportation Improvement Program	Every 4 years but can be more frequent
Statewide Long Range State Transportation Plan	State DOT – (HTA)	State DOT	20 years	Future goals, strategies , and transportation projects at the state/ Islandwide level	Not specified
STIP	State DOT- (PRHTA)	State DOT	4 years	Statewide Transportation Improvement Program	Every 4 years but can be more frequent