ATTACHMENT 2 FIGURES

FIGURE 1: HIGHWAY TRANSPORTATION SYSTEM MAP OF PUERTO RICO

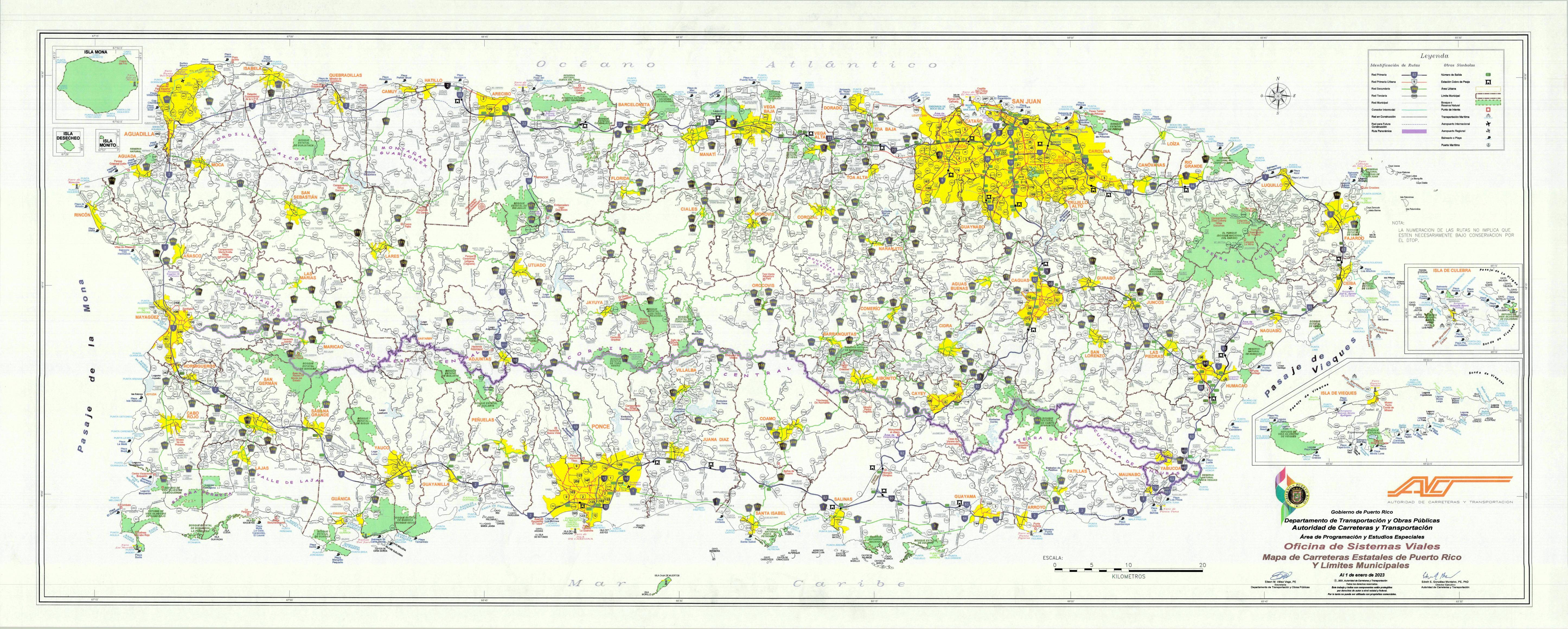


FIGURE 1-A: LOCATION OF PR-10 PRO	DJECT FROM ARECIBO TO UTUADO-ADJUNTAS	PONCE AND PROPOSED PROJECT

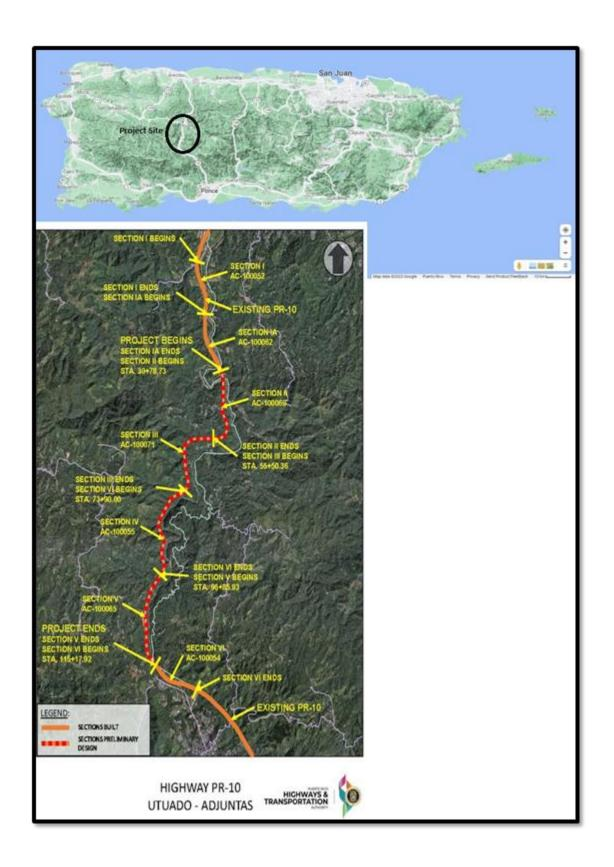


FIGURE 1B: AERIAL PHOTO DESCRIBING THE PROPOSEDSECTIONOF PR-10

PR-10 SEGMENT PROPOSED ALIGNMENT



Source: PRHTA Online Presentation | https://act.dtop.pr.gov/wp-content/uploads/2023/06/Presentacion-junio-2023.pdf

FIGURE 2: FEDERAL HIGHWAY SYSTEM OF PUERTO RICO

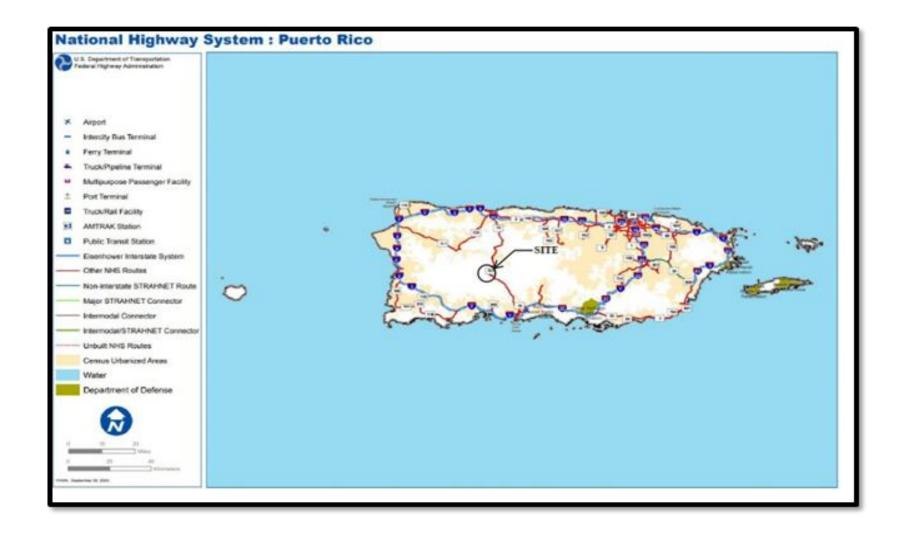
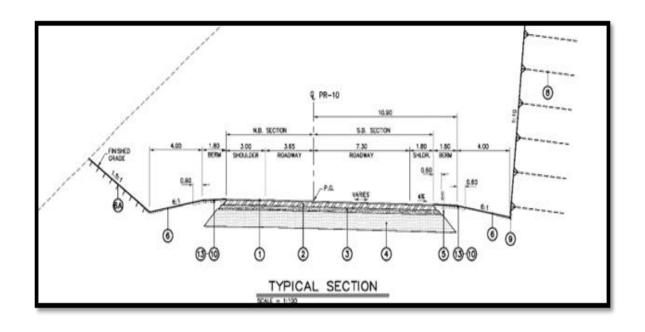


FIGURE 3: PROPOSED PROJECT ALIGNMENT



FIGURE 4: TYPICAL CROSS SECTIONS OF THE PROPOSED HIGHWAY (Cross section shall be adapted to the specific condition of the project area)



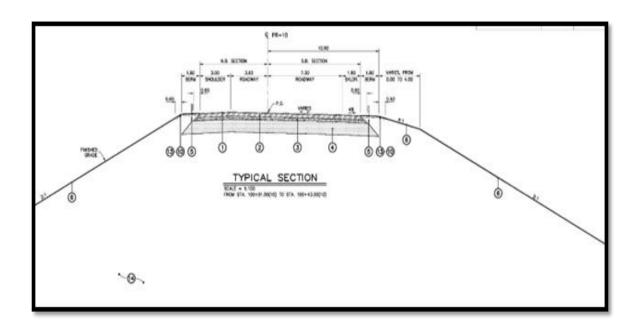


FIGURE 5: DEIS ALIGNMENT ALTERNATIVES IN THE PROPOSED PROJECT REGION

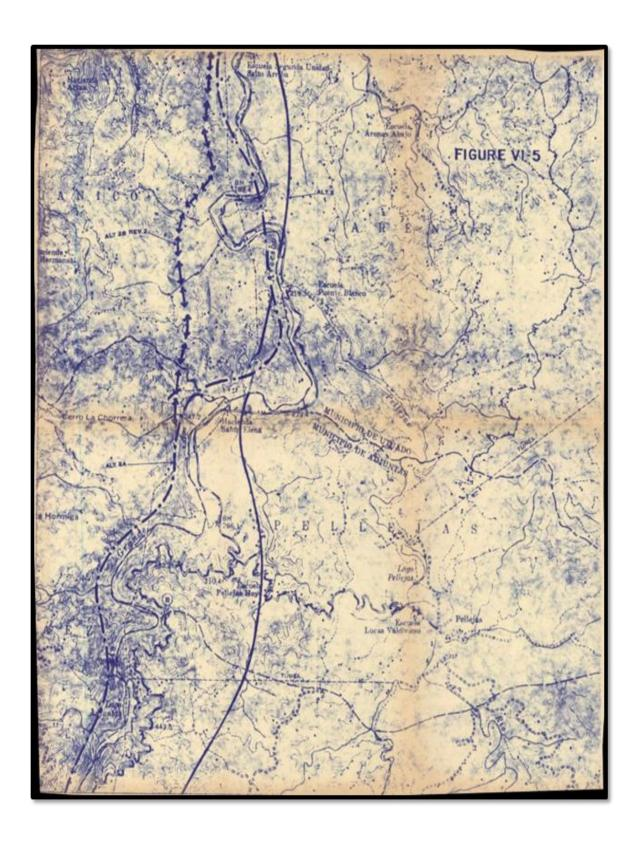


FIGURE 6: ALTERNATIVE ALIGNMENTS OF THE FEIS

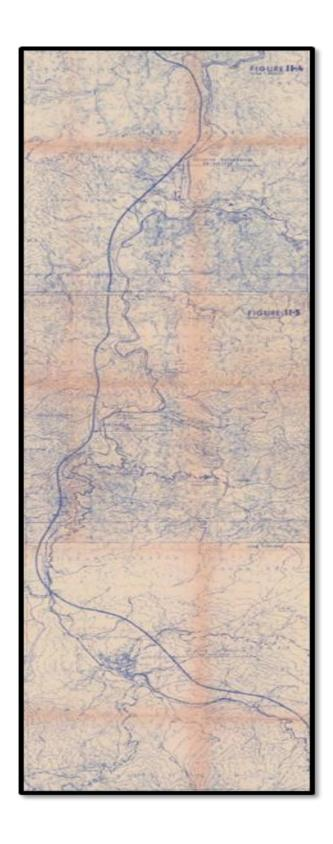
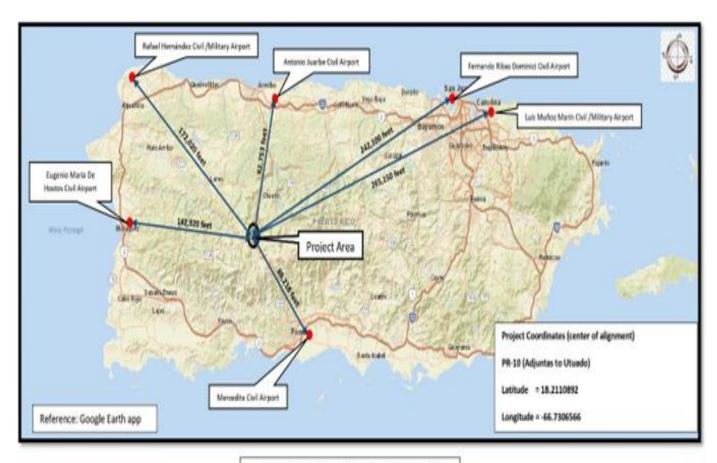


FIGURE 7: AIRPORT HAZARDS MAP



CIVILIAN AND MILITARY AIRPORTS MAP
PR-10

FIGURE 8: COASTAL BARRIER ZONES MAP

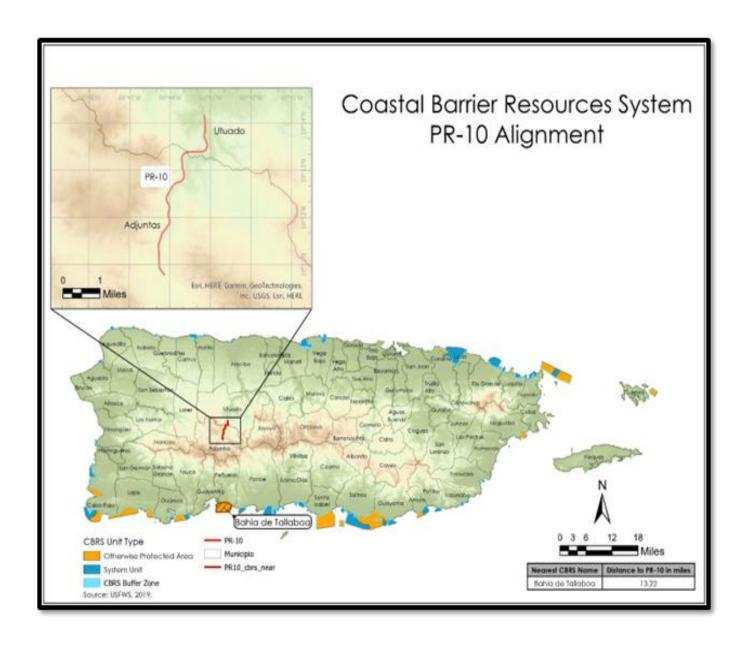


FIGURE 9: FLOOD ZONES MAP

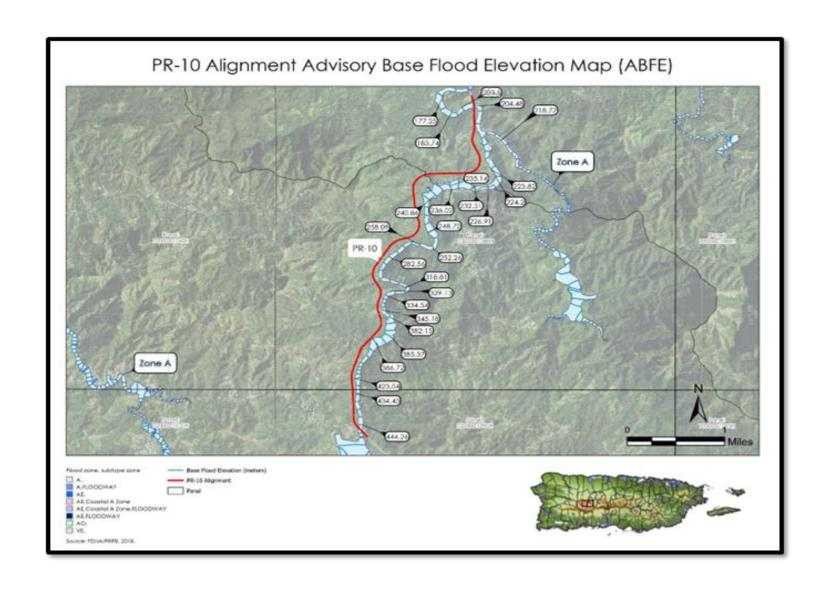


FIGURE 10: EPA DESIGNATED NON-ATTAINMENT AREAS FOR AIR QUALITY

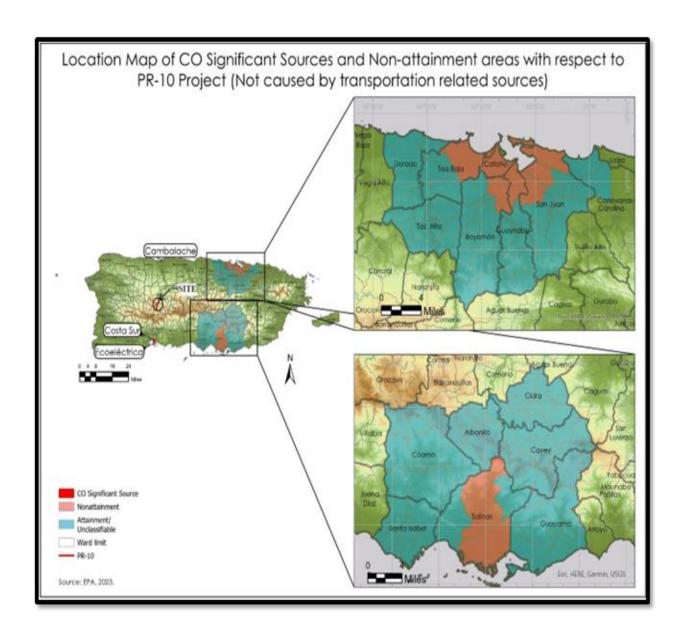


FIGURE 11: LOCATION OF DNER AIR QUALITY MONITORING STATIONS

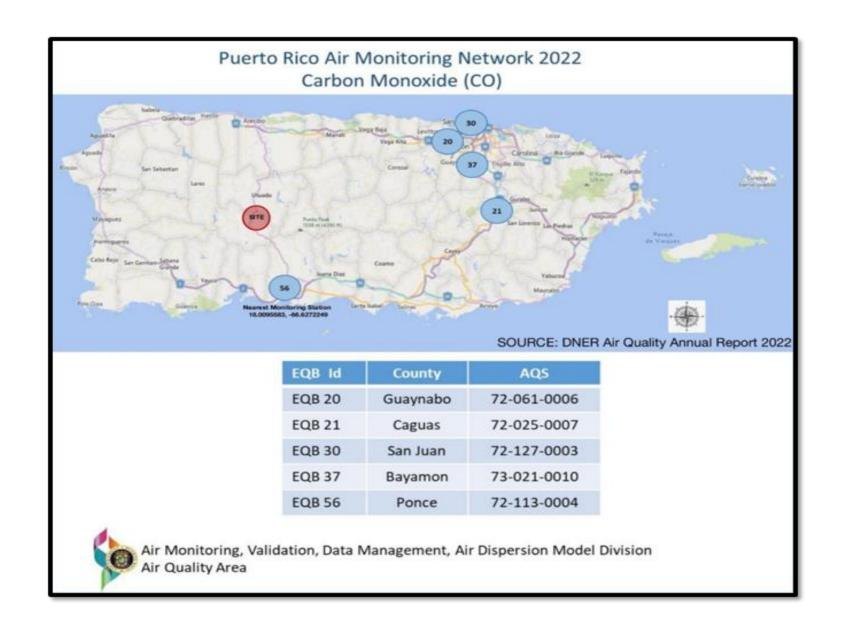


FIGURE 12: COASTAL ZONES MAP

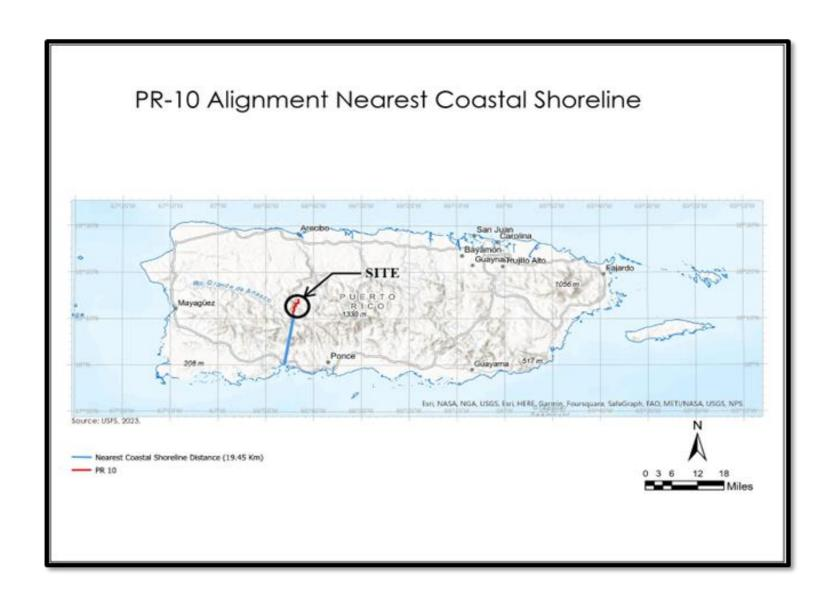


FIGURE 13: LOCATION OF EPA REGULATED FACILITIES THAT HANDLE REGULATED AND TOXIC SUBSTANCES

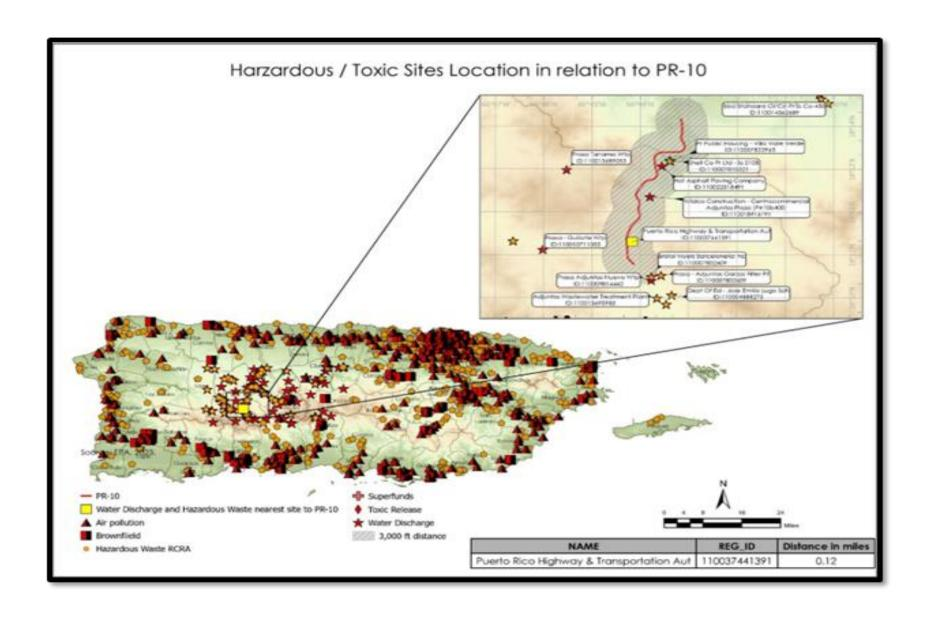


FIGURE 14: CRITICAL HABITATS LOCATION MAP FOR PUERTO RICO

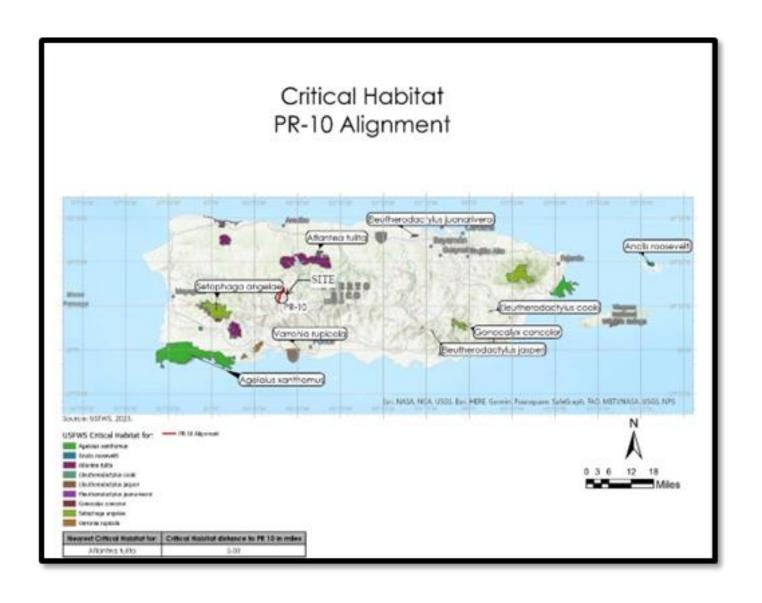


FIGURE 15: FARMLANDS DESIGNATED AREAS MAP

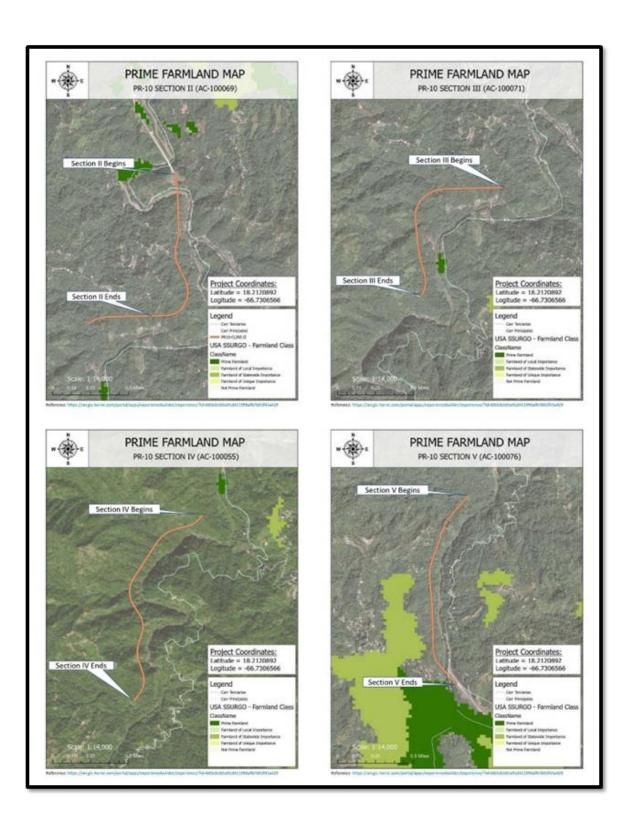


FIGURE 16: FLOOD ZONE MAP OF THE CROSSING OF RIO GRANDE DE ARECIBO

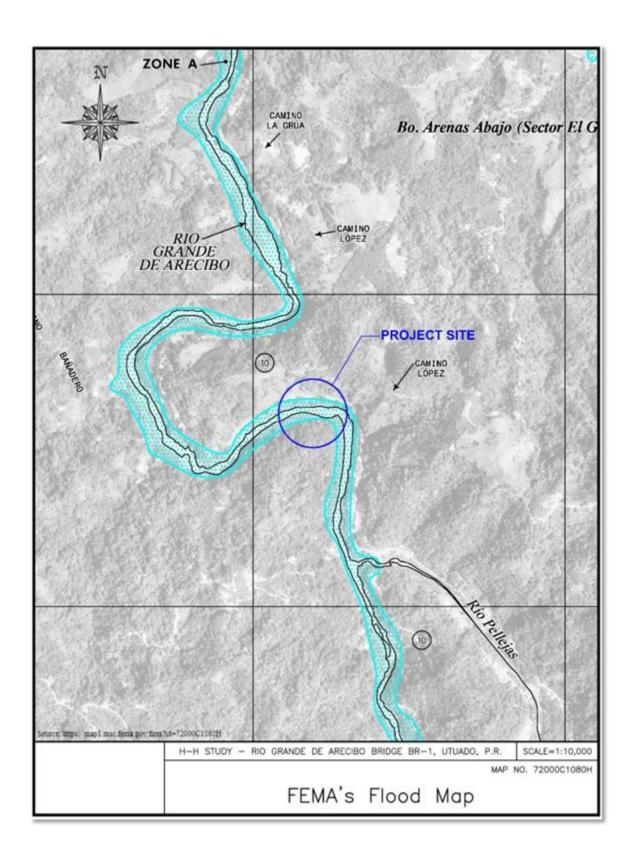


FIGURE 17: TRADITIONAL URBAN CENTERS MAP

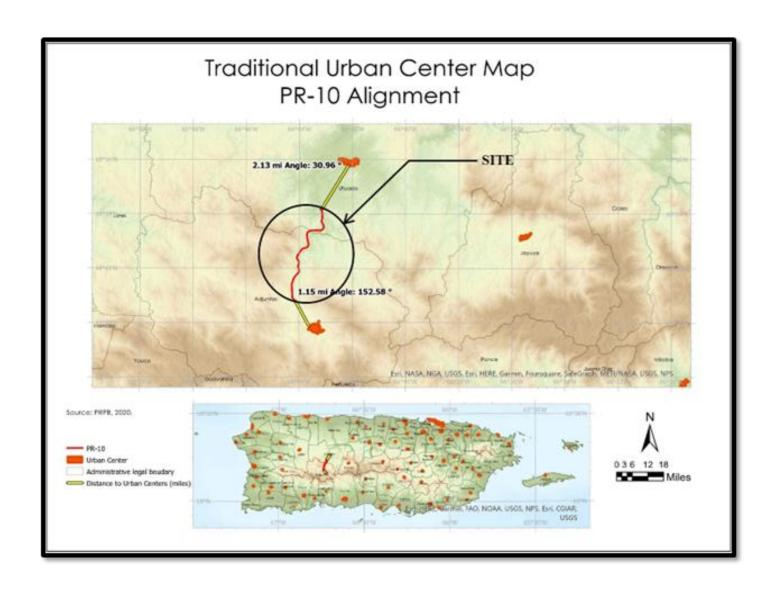


FIGURE 18: SOLE SOURCE AQUIFER MAP

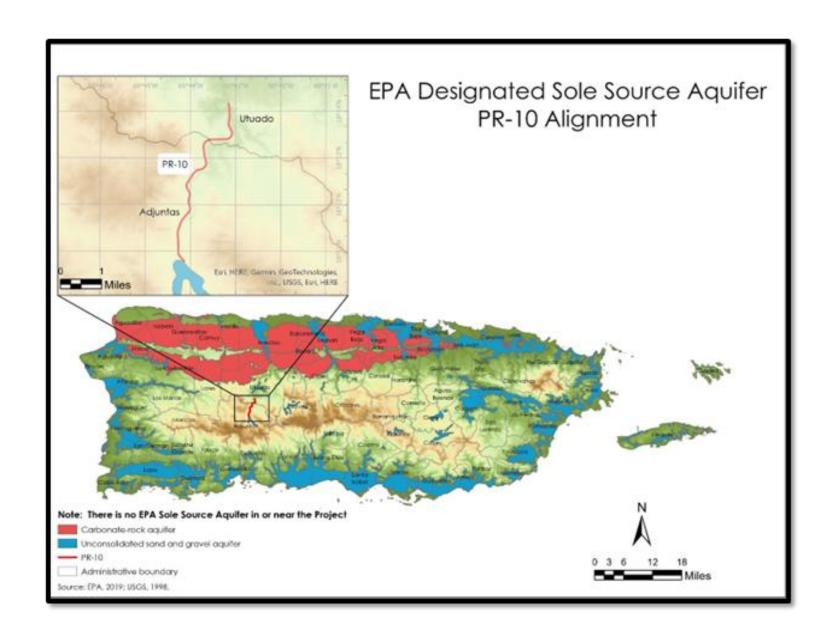


FIGURE 19: WILD AND SCENIC RIVERS MAP

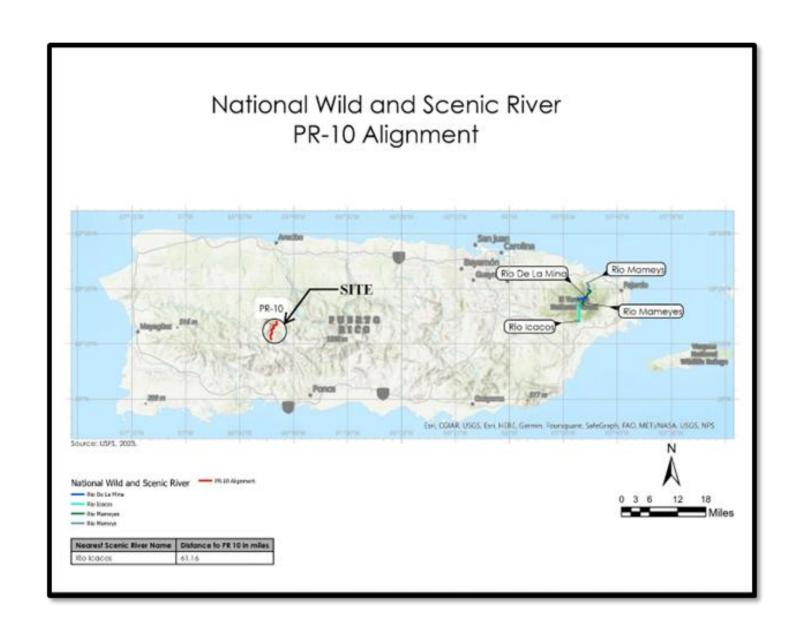


FIGURE 20: SOILS MAP



FIGURE 21: LANDSLIDES SUSCEPTIBLE MAP OF THE PROJECT AREA

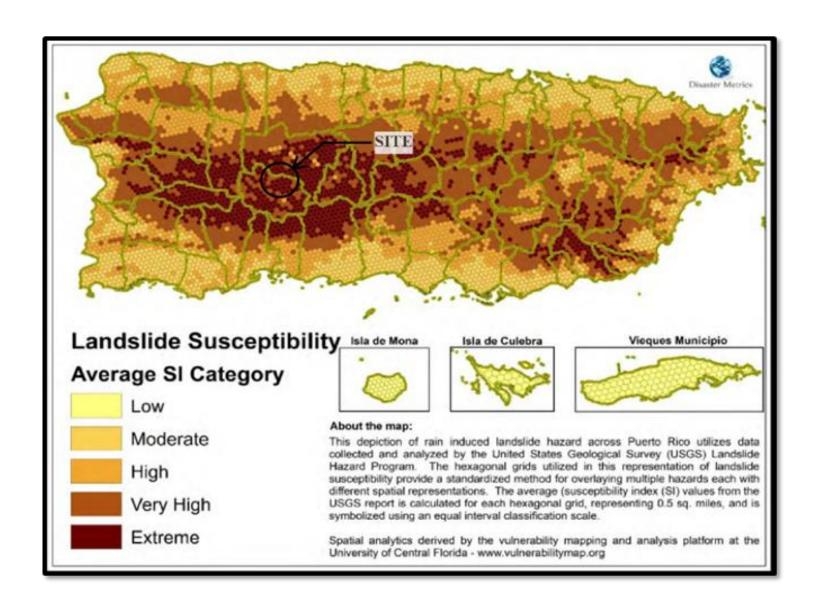


FIGURE 22: PARKS, OPEN SPACES AND RECREATIVE AREAS MAP

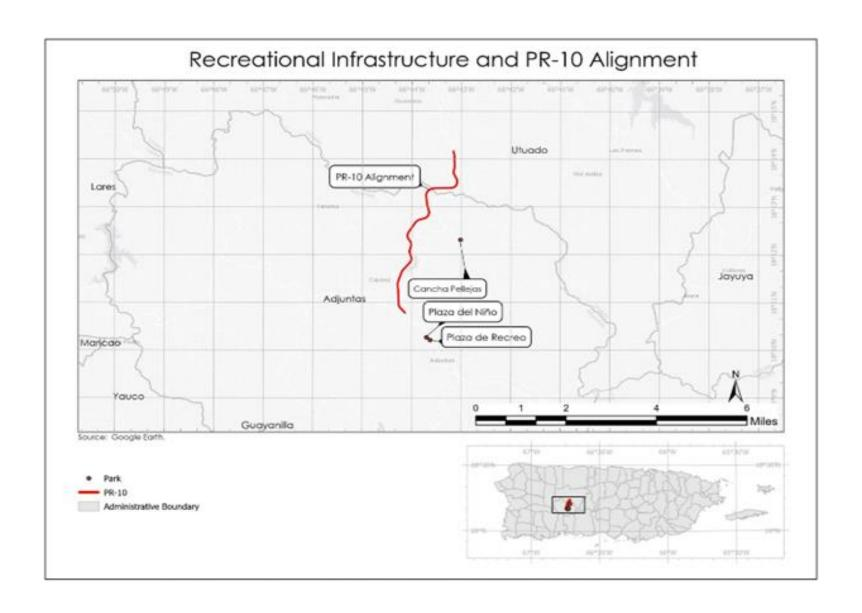


FIGURE 23: PROTECTED AREAS MAP

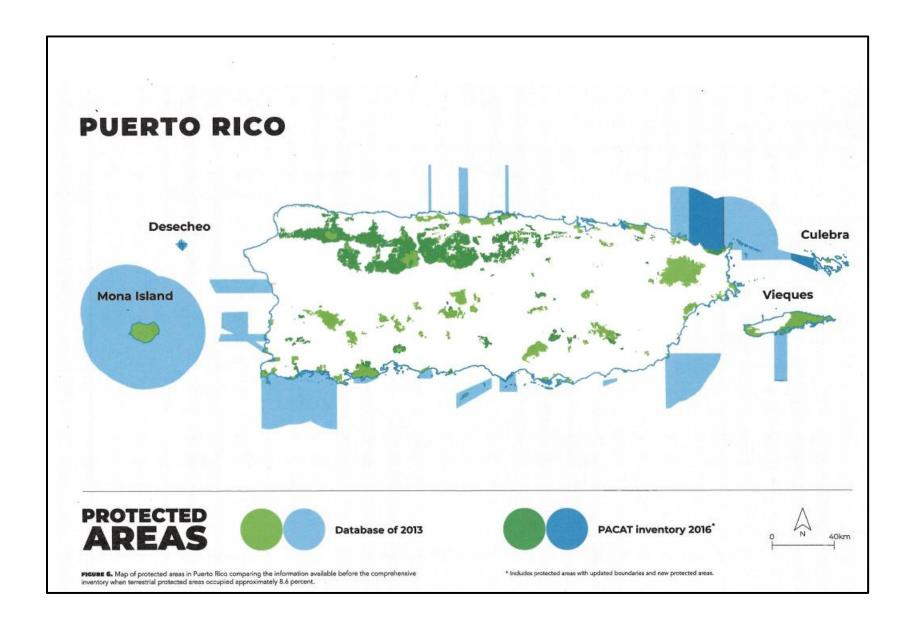


FIGURE 24A: FOREST AND RESERVES MAP

OBTAINED FROM PUERTO RICO INTERACTIVE RESOURCE

FROM THE PUERTO RICO PLANNING BOARD

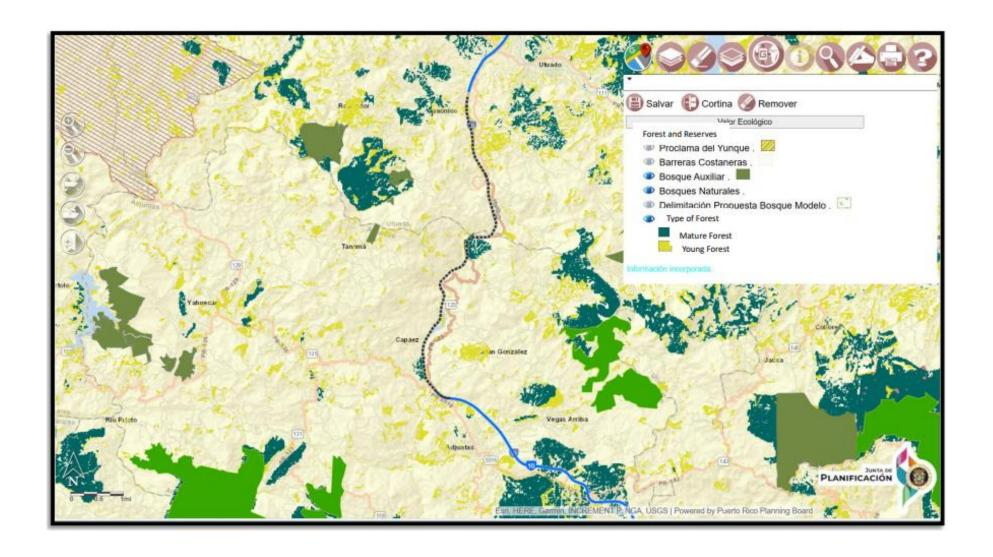


FIGURE 24B: FLORA/FAUNA DESIGNATED HABITATS

OBTAINED FROM THE PUERTO RICO NTERACTIVE RESOURCE

FROM THE PUERTO RICO PLANNING BOARD

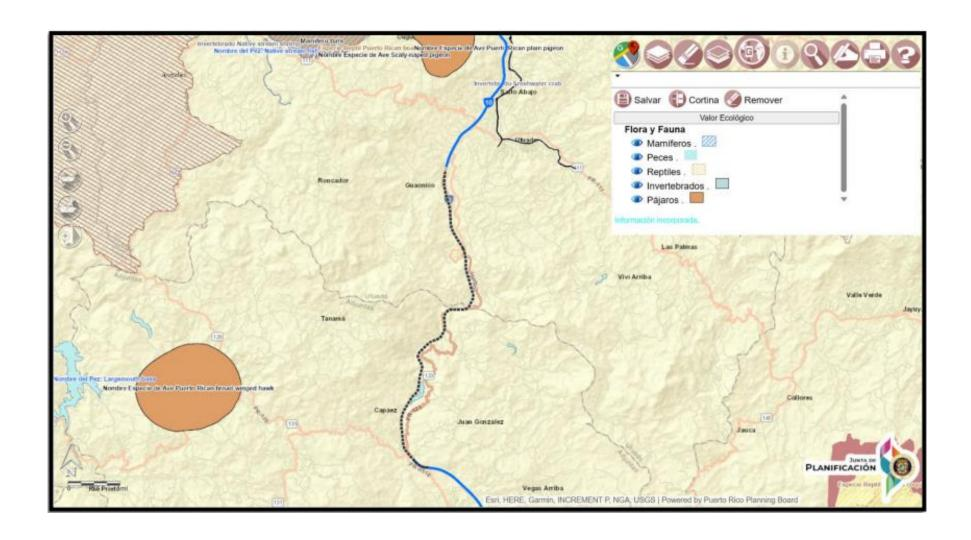


FIGURE 24C: DESIGNATED HABITATS OBTAINED
FROM THE PUERTO RICO INTERACTIVE TOOL PF
THE PUERTO RICO PLANNING BOARD

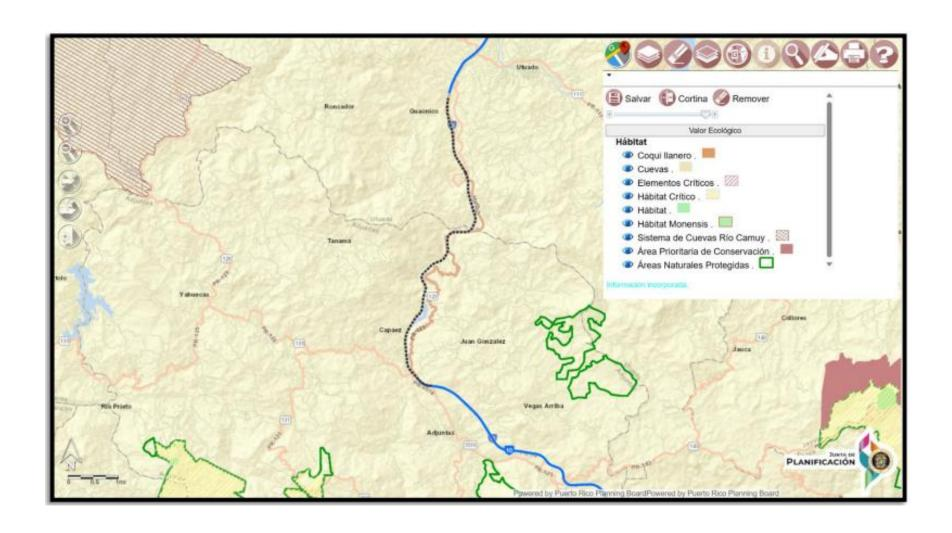


FIGURE 25A: LAND COVER MAP

Puerto Rico State Wildlife Action Plan




Figure 5. Puerto Rico Land Cover 2015. Data obtained from DNER.

FIGURE 25B: LAND STEWARDSHIP MAP

Puerto Rico State Wildlife Action Plan

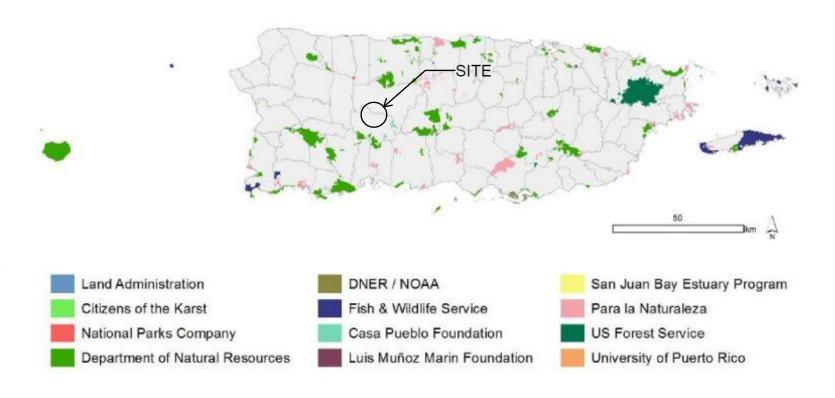


Figure 7. Puerto Rico Land Stewardship 2015. Data obtained from DNER.

FIGURE 25C: CRITICAL ELEMENTS MAP

Puerto Rico State Wildlife Action Plan

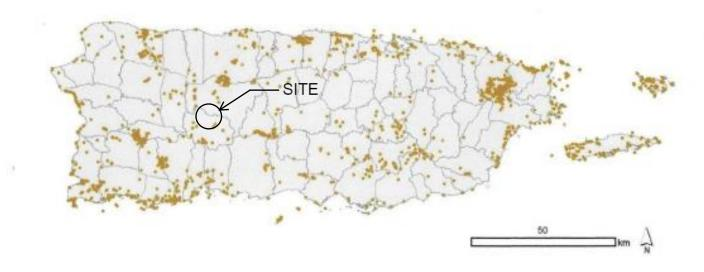


Figure 9. Distribution of Critical Elements in the Natural Heritage Program. Data from DNER 2015.